

AGENDA

COMMITTEE OF THE WHOLE WORKSHOP BOARD OF COUNTY COMMISSIONERS

Board Chambers
Suite 100
Ernie Lee Magaha Government Building - First Floor
221 Palafox Place

May 11, 2017 9:00 a.m.

Notice: This meeting is televised live on ECTV and recorded for rebroadcast on the same channel. Refer to your cable provider's channel lineup to find ECTV.

Call to Order

(PLEASE TURN YOUR CELL PHONE TO THE SILENCE OR OFF SETTING.)

- 2. Was the meeting properly advertised?
- 3. <u>Florida-Alabama Transportation Planning Organization (TPO) DRAFT Fiscal Year 2019-2023 Project Priorities</u>
 (Colby Brown/David Forte 30 min)

A. Board Discussion

- B. Board Direction
- 4. <u>Beulah Interchange and Roadway Project</u> (Joy Blackmon/ Colby Brown/ATKINS - 90 min)
 - A. Board Discussion
 - B. Board Direction
- 5. <u>Safe Neighborhood Sidewalk Plan</u>

(Clara Long/Nick Jordan/Don Christian/Wes Moreno - 30 min)

- A. Board Discussion
- B. Board Direction

6.	Correctional Facility Project/Inmate Housing
	(Amy Lovoy - 45 min)

- A. Board Discussion
- B. Board Direction
- 7. <u>My Government Online (Accela Replacement) and QLess presentation</u> (Shawn Fletcher/Tim Tolbert/Horace Jones 15 min)
 - A. Board Discussion
 - B. Board Direction
- 8. <u>Workers Compensation Program Update</u>

(Amy Lovoy/Bob Dye - 15 min)

- A. Board Discussion
- B. Board Direction
- 9. <u>Escambia Treating Site</u>

(Amy Lovoy - 45 min)

- A. Board Discussion
- B. Board Direction
- 10. Adjourn

Committee of the Whole

Meeting Date: 05/11/2017

Issue: Florida-Alabama TPO Draft FY 2019-2023 Project Priorities

From: Joy D. Blackmon, P.E., Director

Information

3.

Recommendation:

<u>Florida-Alabama Transportation Planning Organization (TPO) DRAFT Fiscal Year 2019-2023 Project Priorities</u>

(Colby Brown/David Forte - 30 min)

A. Board DiscussionB. Board Direction

Attachments

Presentation

Project Priorities



FL-AL TPO Draft FY2019 – 2023 Project Priorities

COMMITTEE OF THE WHOLE WORKSHOP BOARD OF COUNTY COMMISSIONERS

Board Chambers
Suite 100
Ernie Lee Magaha Government Building - First Floor
221 Palafox Place



May 11, 2017 9:00 a.m.

Needs & Benefits

 Projects are selected by the FL-AL TPO typically based on current or future Level of Service

- Reduce congestion and travel time
- Provide improved access to commercial and residential areas
- Provide multi-modal facilities (i.e. bike/ped, transit, etc.)
- Important to local and regional economic growth

Draft FY19-23 Escambia County Project Priority Rankings

TPO Rank	Project	LOS STD/ LOS / AADT
7A	Perdido Key Drive MUP From AL Line to Park Entrance	D 17,700 / C / 12,145
7B	UWF Scenic Bluff's Corridor Connection	N/A
10	Nine Mile Rd From Mobile Hwy to Beulah Rd	C 17,300 / B / 5,189
11	Burgess Rd From US 29 to Hilburn Rd	D 14,800 / D / 8,833
13	US 29 Connector From Nine Mile Rd to US 29	N/A
17	Blue Angel Pkwy From Sorrento Rd to US 98	D 17,700 / F / 19,984
18	Gulf Beach Hwy From Fairfield Dr to Navy Blvd	D 17,700 / F / 21,198
19	Gulf Beach Hwy From Fairfield Dr to Blue Angel Pkwy	D 17,700 / D / 17,077
23	Langley Ave/Tippin Ave/9 th Ave Intersection	D 39,800 / C / 29,810
24	Pinestead-Longleaf Connector From Pine Forest Rd to US29	D 14,800/ D/ 8,170 (Longleaf)

Draft FY19-23 Escambia County Project Priority Rankings

TPO Rank	Project	LOS STD/ LOS / AADT
25	Pine Forest Rd from I-10 to Nine Mile Road	D 17,700 / F / 29,258
26	Perdido Key Dr from AL State Line to Innerarity Pt Rd	D 17,700 / C / 12,145 (w) D 17,700 / F / 18,217 (e)
27	US 90 From Scenic Hwy to Santa Rosa County Line	D 39,800 / C / 29,810
29	Sorrento Rd From Gulf Beach Hwy to Blue Angel Pkwy	D 17,700 / D / 17,077
32	Express Bus – Northwest (ESC/SRC) from Pensacola to Beulah	N/A
33	Mobile Hwy From Nine Mile Rd to Godwin Ln	D 17,700 / C / 9,109
35	Fairfield Dr From Mobile Hwy to Lillian Hwy	D 17,700 / F / 20,610

Board Considerations

FY 2019 - FY 2023 Florida-Alabama TPO Project Priorities

Prepared for

Florida-Alabama Transportation Planning Organization; Florida Department of Transportation, District Three; and Alabama Department of Transportation

Prepared by

West Florida Regional Planning Council
Staff to the Florida-Alabama Transportation Planning Organization



Draft: April 14, 2017

Amended:



This report was financed in part by the U.S. Department of Transportation, the Federal Highway Administration, the Federal Transit Administration, the Florida Department of Transportation, the Alabama Department of Transportation, and local participating governments, in partial fulfillment of UPWP Work Task C.1. This document does not necessarily reflect the official reviews or policies of the U.S. Department of Transportation.

Table of Contents

<u>Section</u>	<u>Page Numbers</u>
Table 1: FY 19 - 23 Committed Non-Strategic Intermodal System (Non-SIS) Capacity Project Priorities – Florida	
Table 2: FY 19 - 23 Non-Strategic Intermodal System (Non-SIS) Project Priorities – Florida	2
Table 3: FY 19 - 23 Committed Strategic Intermodal System (SIS) Project Priorities – Florida	8
Table 4: FY 19 - 23 Strategic Intermodal System (SIS) Project Priorities – Florida	10
Table 5: FY 19 - 23 Capacity Project Priorities – Alabama	13
Table 6: FY 19 - 23 Committed Transportation Systems Management (TSM) Project Priorities	
Table 7: FY 19 - 23 Transportation Systems Management (TSM) Project Priorities	
Table 8: FY 19 - 23 Committed Transportation Alternatives Program (TAP) Project Priorities – Florida	
Table 9: FY 19 - 23 Transportation Alternatives Program (TAP) Project Priorities – Florida	17
Table 10: FY 19 - 23 Committed Transportation Alternatives Program (TAP) Project Priorities – Alabama	19
Table 11: FY 19 - 23 Transportation Alternatives Program (TAP) Project Priorities – Alabama	20
Table 12: FY 19 - 23 Committed Bicycle & Pedestrian Projects – Florida	
Table 13: FY 19 - 23 Bicycle & Pedestrian Project Priorities – Florida	22
Table 14: FY 19 - 23 Committed Bicycle & Pedestrian Project Priorities – Alabama	
Table 15: FY 19 - 23 Bicycle & Pedestrian Project Priorities – Alabama	27
Table 16: FY 19 - 23 Escambia County Public Transportation Priorities Listed by Grant	28
Table 17: FY 19 - 23 Santa Rosa County Public Transportation Priorities Listed by Grant	30
Table 18: FY 19 - 23 Pensacola International Airport Aviation Project Priorities	31
Table 19: FY 19 - 23 Peter Prince Airport Aviation Project Priorities	36
Table 20: FY 19 - 23 Port of Pensacola Seaport Project Priorities	38
Table 21: FY 19 - 23 Bridge Replacement Project Priorities	40
Table 22: FY 19 - 23 Congestion Mitigation and Air Quality (CMAQ) Project Priorities	41
Appendix A - Regional Intelligent Transportation System (ITS) Master Plan Projects	

Table 1: FY 19 - 23 Committed Non-Strategic Intermodal System (Non-SIS) Capacity Project Priorities — Florida
Not Subject to Priority Ranking

Construction funded in the first three years of the Transportation Improvement Program or Underway

FDOT Item- Segment	Project Name	From	То	Project Phase Status	Improvement	
				PD&E Study – Complete		
2186053	Nine Mile Road	Pine Forest	US 29	Design – Complete	Widen to 4 Lanes	
2186053	(ESC)	Road	05 29	ROW – Complete	widen to 4 Lanes	
				Construction – Underway		
				PD&E Study – Complete		
2186057	Nine Mile Road (ESC)	I-10	Pine Forest Road	Design – Underway	Widen to 4 Lanes	
2180057				ROW – Complete		
				Construction – Underway		
	Nine Mile Road (ESC)			PD&E – Complete		
2400050			I-10	Design – Underway	Widon to Allores	
2186056		Beulah Road		ROW – Complete	Widen to 4 Lanes	
				Construction – Underway		
				PD&E – Underway		
	4511 4 (555)			Design – Underway	Interchange	
4378441	17th Avenue (ESC)	At Bayf	ront Parkway	ROW – No Significant Cost		
				Construction – Funded FY 18/19		

Florida-Alabama TPO FY 2019 - FY 2023 Project Priorities Tables Only

Table 2: FY 19 - 23 Non-Strategic Intermodal System (Non-SIS) Project Priorities – Florida

FDOT Item- Segment	Project Name	From	То	Improvement	Phases in Green are Cost Feasible with State/Federal Funds in the 2040 LRTP - Red phases are NOT Cost Feasible with State/Federal Funds	FY 19-23 Priority Ranking
NA	Regional ITS Plan Projects ¹	\$25,000,000 from funding	g sources outside the FDOT Work Program with no impacts to the TPO's Project Priorities			
4280581	Regional ITS Plan Projects	\$1,400	0,000 for Operations ar	d Maintenance/Cap	ital Improvements for ITS	1B
4371151	FY 2019 East Bay Boulevard (CR 399) (SRC)	US 98	SR 87			
4371151	FY 2020 Glover Lane (SRC)	US 90	Berryhill Road			
4371151	FY 2021 West Spencer Field Road (SRC)	US 90	Berryhill Road	Mobilit	ry Management Program \$150,000	2
4371151	FY 2022 Chumuckla Highway/ US 90 (SRC)	Intersection Imp	rsection Improvements			
N/A	FY 2023 (ESC)	TBD	TBD			
4318833		FY 2019 US 98 (SRC)				
4318834 &4318835		FY 2020 US 90 &US 98 (SRC)				
4318836		FY 2021 US 90 & US 98 (SR	C)	Mobility	y Management Projects \$1,500,000	3
4318837	FY 2022 Fairfield Drive (ESC)	US 90 (Mobile Highway)	Lillian Highway		,	
4409041	FY 2023 Main Street (ESC)	Barrancas Avenue	Clubbs Street			
4217331	Public Trans	portation Capital Improvem	ents Flex Funds		\$300,000	4

¹Regional ITS Plan projects are listed in Appendix A.

Table 2: FY 19 - 23 Non-Strategic Intermodal System (Non-SIS) Project Priorities – Florida

FDOT Item- Segment	Project Name	From	То	Improvement	Phases in Green are Cost Feasible with State/Federal Funds in the 2040 LRTP - Red phases are NOT Cost Feasible with State/Federal Funds	FY 19-23 Priority Ranking	
N/A	(ESC) FY 18/19						
N/A	(ESC) FY 19/20						
N/A	(SRC) FY 20/21			Bicycle	e/Pedestrian Projects \$350,000	5	
N/A	(SRC) FY 21/22						
N/A	(SRC) FY 22/23						
4409041	W. Main Street	Barrancas Avenue	Clubbs Street	Comp	loto Stroots Drogram \$250,000	6A	
N/A	US 90	Willing Street	Stewart Street	Comp	lete Streets Program \$250,000	6B	
4389082	SR 292 Perdido Key Drive (ESC)	Alabama Line	Park Entrance			7A	
N/A		Florida's Scenic Bluff's Corr West Florida Campus and a Road/Greenbrier Road	9		7B		
NA	Safety Education Program			\$60,000		8	
NA	Compress Natural Gas (CNG) Program			\$60,000		9	
					PD&E – Complete		
2186055	Nine Mile Road	Nine Mile Road	Beulah Road	Widen to 4 lanes	Design – Funded FY 17/18	10	
2100055	(ESC)	Mobile Highway			ROW – Funded FY 19/20 and FY 20/21		
					Construction ¹		
					PD&E – Complete		
					Design – Complete]	
2184291	Burgess Road (ESC)	US 29	Hilburn Road	Widen to 4 lanes	ROW – Funded FY 17/18 with Local and	11	
					State funds and FY 20/21 with State funds	.	
					Construction ¹	12	
			Portside Drive	Widen to 6 lanes	PD&E – Complete		
2204401	US 98 (SRC)	C) Bayshore			Design – Complete		
	, ,	Drive	Drive			ROW – Underway	
					Construction ¹		

¹Phase NOT currently funded in the Transportation Improvement Program (TIP) or FDOT Five Year Work Program.

Table 2: FY 19 - 23 Non-Strategic Intermodal System (Non-SIS) Project Priorities – Florida

FDOT Item- Segment	Project Name	From	То	Improvement	Phases in Green are Cost Feasible with State/Federal Funds in the 2040 LRTP - Red phases are NOT Cost Feasible with State/Federal Funds	FY 19-23 Priority Ranking		
	US 29 Connector	Beulah Road	US 29	New 4 lane facility	PD&E – Underway			
	(ESC) ²	Interchange	03 23	TVEW 4 latte facility	Design – Cost Feasible with Local funds ¹			
NA	Road. As this stud	dministering a PD&E Study dy progresses, it is the Depo	artment's intent to cor	nsider adding the	ROW – Cost Feasible with Local funds ¹	13		
	information obtain corridor. If the inform	erchange to the Strategic I. ned from the study to deter nation supports the need to beyond the PD&E phase w	mine if the facility will add Beulah Road to t	l function as a SIS he SIS, phases of the	Construction			
					PD&E – Underway			
4400151	LIC OO (CDC)	Glover Lane / Old	SR 87N Stewart	Widen to 4 lanes	Design – Funded FY17/18	1.4		
4409151	US 90 (SRC)	Highway 90	Street		ROW ¹	14		
					Construction			
					PD&E – Underway	 15 		
4409153	US 90 (SRC)	CR 89 / Ward Basin Road	SR 87S	Widen to 4 lanes	Design – Funded FY18/19 and FY 19/20			
4409133					ROW ¹			
					Construction			
					PD&E – Underway			
2204363	US 90 (SRC)	Escambia County Line	Glover Lane / Old	Widen to 6 lanes	Design ¹	16		
2204303	03 30 (SIC)	Escambia County Line	Highway 90	Highway 90	Highway 90	vay 90	ROW	10
					Construction			
				1	PD&E – Complete			
					Design – Underway	17		
4210121	Blue Angel Parkway (ESC)	Sorrento Road	US 98	Widen to 4 lanes	ROW Funded in FY 20/21 with local funds			
					Construction – Cost Feasible with Local funds ¹ .			
					PD&E – Funded FY17/18 and FY18/19	18		
2424005	Gulf Beach	Gulf Beach	Navy Boulevard	Widen to 4 lanes	Design ¹			
2184932	Highway (ESC)	Fairfield Drive			ROW ¹			
					Construction ¹			

¹Phase NOT currently funded in the Transportation Improvement Program (TIP) or FDOT Five Year Work Program.

² The PD&E Study for the Beulah Road Interchange is funded under project #4331131 with state and federal SIS funds

Table 2: FY 19 - 23 Non-Strategic Intermodal System (Non-SIS) Project Priorities – Florida

FDOT Item- Segment	Project Name	From	То	Improvement	Phases in Green are Cost Feasible with State/Federal Funds in the 2040 LRTP - Red phases are NOT Cost Feasible with State/Federal Funds	FY 19-23 Priority Ranking	
					PD&E – Funded FY17/18 and FY18/19		
2184933	Sorrento Road/Gulf Beach Highway	Blue Angel Parkway	Fairfield Drive	Widen to 4 lanes	Design ¹	19	
2184933	(ESC)	Dide Aligei Falkway	Tairrield Drive	Wideli to 4 lalles	ROW ¹	19	
	(230)				Construction		
					PD&E ¹		
NA	Bayfront Parkway	Tarragona Street	Chase Street	2 Lane	Design ¹	20	
IVA	(PNS)	Tarragona Street	Chase Street	Improvement	ROW – Not Required	20	
					Construction ¹		
					PD&E ¹	21	
NA	Main Street (PNS)	et (PNS) Barrancas Avenue Clubbs Street	as Avenue Clubbs Street 2 Lane Improvement	2 Lane Improvement	Design ¹		
IVA					ROW – Not Required		
						Construction ¹	
NA	Express Bus Service (ESC/SRC)	Milton	Beulah	New Bus Route Capital Purchase	n/a	22	
					PD&E – Complete		
		Langley			Design is at 30% and on hold pending		
2186202	Avenue/Tippin Avenue/9th Avenue	Major In	ntersection Improvement		future funding	23	
	(ESC)				ROW		
	(LSC)				Construction		
					PD&E – Complete		
4210141	Pinestead-Longleaf	Dive Ferret Dec 1	US 29	Widen to 4 lanes	Design – Underway	24	
4210143	Connector (ESC) ²	Pine Forest Road			ROW		
					Construction		

¹Phase NOT currently funded in the Transportation Improvement Program (TIP) or FDOT Five Year Work Program.

² Escambia County will be requesting FDOT to change the project limits from Pine Forest Road to Kemp and Kemp to US 29 and funding on this project since TRIP money has been involved in this Project.

Table 2: FY 19 - 23 Non-Strategic Intermodal System (Non-SIS) Project Priorities – Florida

FDOT Item- Segment	Project Name	From	То	Improvement	Phases in Green are Cost Feasible with State/Federal Funds in the 2040 LRTP - Red phases are NOT Cost Feasible with State/Federal Funds	FY 19-23 Priority Ranking
NA	Pine Forest Road (ESC)	I-10	Nine Mile Road	Widen to 4 lanes	PD&E ¹ Design ¹ ROW ¹	25
4210111	SR 292 Perdido Key Drive (ESC)	Alabama State Line	Gulf Beach Highway/ Innerarity Point Road	Provide multimodal Improvement	Construction ¹ PD&E – Complete PD&E ¹ ROW Construction	26
2204362	US 90 (ESC)	Scenic Highway	Santa Rosa County Line	Widen to 6 lanes	PD&E – Underway Design¹ ROW Construction	27
2204265	US 98 (SR 30) (SRC)	East of Ramble Bay Lane	Okaloosa County Line	Widen to 6 lanes	PD&E – Underway Design – Funded FY20/21 and FY 21/22 ROW Construction	28
4210112	Sorrento Road (ESC)	Gulf Beach Highway/Innerarity Point Road	Blue Angel Parkway	Widen to 4 Lanes	PD&E – Complete Design ¹ ROW Construction	29
NA	US98 (SR30) (SRC)	At SR 399		Major Intersection Improvement	PD&E ¹ Design ¹ ROW Construction	30
2204262	US98 (SR30) (SRC	Portside Drive	East of Ramble Bay Lane	Widen to 6 Lanes	PD&E – Underway Design¹ ROW Construction	31

¹Phase NOT currently funded in the Transportation Improvement Program (TIP) or FDOT Five Year Work Program.

Table 2: FY 19 - 23 Non-Strategic Intermodal System (Non-SIS) Project Priorities – Florida

FDOT Item- Segment	Project Name	From	То	Improvement	Phases in Green are Cost Feasible with State/Federal Funds in the 2040 LRTP - Red phases are NOT Cost Feasible with State/Federal Funds	FY 19-23 Priority Ranking
NA	Express Bus - Northwest (ESC/SRC)	Pensacola	Beulah	New Bus Route Capital Purchase	n/a	32
NA	Mobile Highway (ESC)	Nine Mile Road (US 90A	Godwin Lane	Widen to 4 Lanes	PD&E ¹ Design ¹ ROW Construction	33
4369021	Navarre Community Access Road (SRC)	Edgewood Drive	Whispering Pines Road	Construct 2 lane Connectivity	PD&E ¹ Design ¹ ROW Construction	34
NA	Fairfield Drive (ESC)	Mobile Highway	Lillian Highway	Widen to 4 Lanes	PD&E ¹ Design ¹ ROW Construction	35
NA	Berryhill Road (SRC)	Woodbine Road	West Spencer Field Road	Widen to 3 Lanes	PD&E ¹ Design ¹ ROW Construction	36
NA	Woodbine Road (SRC)	US 90	Berryhill Road	Widen to 4 Lanes	PD&E ¹ Design ¹ ROW Construction	37
NA	East Bay Boulevard (SRC)	SR 87	Edgewood Drive	Enhanced 2 lane facility	PD&E ¹ Design ¹ ROW Construction	38

¹Phase NOT currently funded in the Transportation Improvement Program (TIP) or FDOT Five Year Work Program.

Table 3: FY 19 - 23 Committed Strategic Intermodal System (SIS) Project Priorities – Florida Not Subject to Priority Ranking

FDOT Item- Segment	Project Name	From	То	Project Phase Status	Improvement		
				PD&E Study – Complete			
2224771	1.40 (555)	Davia Hiskory	Carrie High	Design – Complete	NACIONA A CIONA		
2224//1	I-10 (ESC)	Davis Highway	Scenic Highway	ROW – Complete	Widen to 6 Lanes		
				Construction – Underway			
				PD&E Study – Complete			
2204424	CD 97 (CDC)	Eglin AFB	2 miles south of	Design – Complete	Widon to 4 Lancs		
2204424	SR 87 (SRC)	Boundary	the Yellow River	ROW – Complete	Widen to 4 Lanes		
				Construction – Underway			
	I-10 (ESC)				PD&E – Complete		
4130623		Escambia Bay	Avalon Boulevard	Design – Complete	Widen to 6 Lanes		
4130023		Bridge		ROW – Not Required			
				Construction – Underway			
				PD&E – Complete			
2186031	US 29 (ESC)	I-10	9 1/2 Mile Road	Design – Complete	Widen to 6 Lanes		
2100031	03 29 (E3C)	1-10	9 1/2 Wille Koau	ROW – Complete	Wideli to 6 Lalles		
				Construction – Funded FY 15/16			
				PD&E – Complete			
	CD 07 (5-5)	2 miles south of the Yellow River	CR 184	Design – Complete	Widen to 4 Lanes		
2204427	SR 87 (SRC)			ROW – Complete			
				Construction – Underway			

Table 3: FY 19 - 23 Committed Strategic Intermodal System (SIS) Project Priorities – Florida Not Subject to Priority Ranking

FDOT Item- Segment	Project Name	From	То	Project Phase Status	Improvement
				PD&E – Complete	
2224762	1.40 (550)	at US 29 (S	SR 95)	Design – Complete	Modify
2224762	I-10 (ESC)	Phase I		ROW not Required	Interchange
				Construction – Underway	

Table 4: FY 19 - 23 Strategic Intermodal System (SIS) Project Priorities – Florida

FDOT Item- Segment	Project Name	From	То	Phases in Green are Cost Feasible with State/Federal Funds in the 2040 LRTP - Red phases are NOT Cost Feasible with State/Federal Funds	Improvement	FY 19-23 Priority Ranking
2224761	I-10 (ESC)	at US 2	29 (SR 95)	PD&E – Complete Design – Underway ROW – Funded FY 20/21 and FY 21/22 Construction ¹	Interchange	1
4331131	Beulah Road Interchange (ESC)	at I-1	.0 (SR 8)	PD&E- Underway Design ¹ ROW Construction	New Interchange (I-10 at Beulah Road)	2
NA	I-10 (ESC)	at Nine	Mile Road	PD&E Design ROW Construction	Safety/Operation Improvement West Bound Nine Mile Road	3A
4379051 ²	I-10 (ESC)	Alabama Line	West of US 29 (SR 95)	PD&E – Funded FY 17/18 Design ¹ ROW ¹ Construction ¹	· Widen to 6 Lanes	3B
	US 29 Connector (ESC)	Beulah Road Interchange	US 29	PD&E – Underway Design ¹		
NA	interchange at 1-10 it is the Departmer	nt's intent to conside	this study progresses,	ROW	New 4 lane facility	4
	evaluating informat if the facility will fur supports the need to	ion obtained from th action as a SIS corrid add Beulah Road to	ne study to determine or. If the information the SIS, phases of the eligible for SIS funds	Construction	idelity	
				PD&E – Complete		
4167482	SR 87 North (SRC)	CR 87A (Langley	TPO Urban	Design – Underway	Widen to 4 lanes	
	,	Street) Boundary		ROW Construction		

¹Phase NOT currently funded in the Transportation Improvement Program (TIP) or FDOT Five Year Work Program

²Current PD&E limits is from West of Nine Mile Road to West of US 29 (SR 95). Escambia County requests the PD&E Limits be Alabama State Line to West of US 29.

Table 4: FY 19 - 23 Strategic Intermodal System (SIS) Project Priorities – Florida

FDOT Item- Segment	Project Name	From	To Phases in Green are Cost Feasil with State/Federal Funds in the 2 LRTP - Red phases are NOT Co Feasible with State/Federal Fun		Improvement	FY 19-23 Priority Ranking
4210121	Blue Angel Parkway (ESC)	Sorrento Road	US 98	PD&E — Complete Design — Underway ROW Funded in FY 20/21with local funds Construction	Widen to 4 lanes	6
4167483	SR 87 Connector (SRC)	SR 87 South	SR 87 North	PD&E – Underway Design – Funded FY 18/19 ROW Construction	Widen to 4 lanes	7
NA	Blue Angel Parkway (ESC)	US 98	Saufley Field Road	PD&E – Complete Design ¹ ROW Construction	Widen to 4 lanes	8
2204265	US 98 (SR 30) (SRC)	East of Ramble Bay Lane	Okaloosa County Line	PD&E – Underway Design – Funded FY 20/21 and FY 21/22 ROW Construction	Widen to 6 lanes	9
NA	US 98 (SR 30) (ESC)	Florida-Alabama State Line	Blue Angel Parkway	PD&E ¹ Design ¹ ROW Construction	Widen to 4 lanes	10
NA	US 98 (SR 30) (SRC)	At	SR 399	PD&E ¹ Design ¹ ROW Construction	Major Intersection Improvement	11

¹Phase NOT currently funded in the Transportation Improvement Program (TIP) or FDOT Five Year Work Program.

Table 4: FY 19 - 23 Strategic Intermodal System (SIS) Project Priorities – Florida

FDOT Item- Segment	Project Name	From	То	To Phases in Green are Cost Feasible with State/Federal Funds in the 2040 LRTP - Red phases are NOT Cost Feasible with State/Federal Funds		FY 19-23 Priority Ranking
				PD&E – Underway		
2204262	US 98 (SR 30)	Portside Drive	East of Ramble Bay Lane	Design ¹	Widen to 6 lanes	12
2204202	(SRC)	Fortside Drive		Lane ROW		12
				Construction		
				PD&E ¹		
N/A	1.10 (556)	110.20	Davia Hisburgu	Design ¹	Midan to Olaman	12
NA	I-10 (ESC)	US 29	Davis Highway	ROW	Widen to 8 lanes	13
				Construction		

¹Phase NOT currently funded in the Transportation Improvement Program (TIP) or FDOT Five Year Work Program.

Table 5: FY 19 - 23 Capacity Project Priorities – Alabama

ALDOT Item- Segment	Project Name	From	То	Phases in Green are Cost Feasible with State/Federal Funds in the 2040 LRTP - Red phases are NOT Cost Feasible with State/Federal Funds	Improvement	FY 19-23 Priority Ranking
100066601 100040566 100040567 100040568	SR 180 (Canal Road)	SR 59	Foley Beach Expressway	Design – Underway ROW– Funded FY 18/29 Utilities – Funded FY 19/20 Construction – Funded in FY 20/21	Widen to 5 lanes	1
100066422 100040588 100040589	SR 180 (Canal Road)	Foley Beach Expressway	SR 161 (Orange Beach Boulevard)	Design –Underway Utilities – Funded FY 20/21 Construction – Funded in FY 21/22	Widen to 5 lanes	2

¹Phase NOT currently funded in the Transportation Improvement Program (TIP) or ALDOT Five Year Work Program

Table 6: FY 19 - 23 Committed Transportation Systems Management (TSM) Project Priorities Not Subject to Priority Ranking

FDOT Item- Segment	Construction Scheduled	Project Description/Limits	Improvement
NA	FY 13/14 – Push Button Project (ESC)	SR 727 (Fairfield Drive) @ SR 10A (Mobile Highway) ¹	Extend Southbound right turn lane to 500 feet
NA	FY 13/14 – Push Button Project (ESC)	SR 727 (Fairfield Drive) @ SR 10A (Mobile Highway) ¹	Construct Eastbound right turn lane with 200 feet of storage
4317851 (ESC)	FY 16/17	SR 742 (Creighton Road) @ SR 289 (9 th Avenue)	Construct dual Eastbound left turn lanes with 495 feet of storage.
4317852 (ESC)	FY 16/17	SR 289 (9 th Avenue) @ SR 742 (Creighton Road)	Construct dual Northbound left turn lanes with 495 feet of storage
4334481 (ESC)	FY 16/17	SR 10A (Mobile Highway) @ Woodside Drive	Construct a Westbound left turn lane with 150 feet of storage
4382761 (ESC)	FY 16/17	SR 291 (N. Davis Highway) @ University Parkway	Install Advance Warning Street Signs on Southbound Approach Intersections Install Retro Reflective Backplates Install Supplemental Post Mounted Signal Head
4367191 (ESC)	FY 17/18	SR 295 (New Warrington Rd) @ CR 298A (Jackson Street)	Construct Northbound right turn lane and Southbound right turn lane on SR 295; Redesign the existing northbound and southbound left-turn lanes on SR 295; and Extend eastbound and westbound left-turn lanes on W. Jackson to provide at least 150 feet of storage
4367241 (ESC)	FY 17/18	SR 10A (US 90) Mobile Highway @ CR 99 (Beulah Road)	Construct turn lane and Traffic Signal Cross Drain improvements on Mobile Highway
4381501 (ESC)	FY 17/18	Escambia County Video Camera Vehicle Detection	Installation of Video Detection Equipment at a total of nine intersections on SR 10A (Nine Mile Road), SR 295 (New Warrington Road), and SR 95 (US 29)
4367201 (ESC)	FY 18/19	SR 292 (Gulf Beach Highway) @ SR 727 (Fairfield Drive)	Construct Westbound right turn lane channelized and Southbound left turn lane with 100 feet of storage, signalization upgrade
4406581 (ESC)	FY 19/20	SR 292 (Gulf Beach Highway) @ Patton Drive SR 292 (Gulf Beach Highway) @ Sunset Avenue	1 - Signalize Patton Drive and Sunset Avenue 2 - Access management to intersection turn lanes 3 - Widen road to facilitate turn lane improvements

¹Project will be completed under FDOT Item Segment #430785-1 Mobile Highway Resurfacing Project from Edison Drive to Lynch Street.

Table 7: FY 19 - 23 Transportation Systems Management (TSM) Project Priorities

FDOT Item- Segment	FY 19-23 Priority Ranking	Major Street	Minor Street	Description	Estimated Costs
N/A	1	SR 292 (Sorrento Road) (ESC)	CR 293 (Bauer Road)	 1 - Construct Eastbound Right Turn Lane 2 - Construct Northbound Right Turn Lane 3 - Extend Westbound Left Turn Lane 4 - Extend Westbound Right Turn Lane 5 - Reconfigure Signal Hardware 	\$804,274 for Construction \$111,400 for ROW
N/A	2	SR 30 (US 98) (SRC)	Luneta Prado	1 - Access Management 2 - Additional Turn Lanes	\$310,210 for Construction \$100,000 for ROW
4399641	3	SR 292 (Sorrento Road) (ESC)	CR 292A (Innerarity Point Road)	 1 – Construct Southbound Right Turn Lane 2 – Construct Westbound Right Turn Lane 3 – Extend Eastbound Left Turn Lane 	\$904,735 for Construction \$236,000 for ROW
N/A	4	SR95 (US29) (ESC)	CR 186 (Kingsfield Road)	 Reconstruct Span Wire Signal Construct Eastbound Right Turn Lane Reconstruct Railroad Grade Crossing 	\$640.718 for Construction \$0 for ROW
N/A	5	State Sy	stem wide	1 - Uninterrupted Power Supply Upgrades to Intersections	In Progress

Note: The TPO is actively seeking additional projects for the TSM project priority list. These projects may come from existing and future corridor studies as well as requests from the TPO or the general public.

Table 8: FY 19 - 23 Committed Transportation Alternatives Program (TAP) Project Priorities – Florida Not Subject to Priority Ranking

FDOT Item- Segment	Project Name	From	То	Description
4370851	Bauer Road (ESC)	Sorrento Rd	Gulf Beach Hwy	This project will install paved shoulders along both sides of Bauer Rd in Escambia County. The project length is approximately 1.29 miles and begins at Sorrento Rd (SR-292) and ends at Gulf Beach Hwy (CR-292A). This project will connect to existing paved shoulders on Gulf Beach Hwy and will terminate at the entrance to Big Lagoon State Park. Funded in FY 16/17.
4370872	Glover Lane	Hobbs Middle School	Hamilton Bridge Road	Project will install 2,800 feet of sidewalk on the west side of Glover Lane connecting Hobbs Middle School to Hamilton Bridge Road. Funded in FY 17/18.
4369851	King Middle School Sidewalks (SRC)	Stewart St	Dogwood Dr	Project is located between SR87 (Stewart St) and SR89 (Dogwood Dr) with 5,945 feet of sidewalk installation. On the east side of Byrom St, north of Magnolia St, 2,640 feet of sidewalk will connect Magnolia St and Rosasco St. The 505 foot, north side of the King St sidewalk will connect SR87 (Stewart St) to Byrom St. Rosasco St is a connector between SR87 (Stewart St) and SR89 (Dogwood Dr). A 2,800 foot sidewalk will be located on the north side of Rosasco St. Funded in FY 17/18
4335752	Blackwater Heritage Trail Connector (SRC)	Old US 90	Henry Street	Sidewalk on north side of Old Highway 90 from Blackwater Heritage Trail to Henry Street. Funded in FY 17/18
4370871	Hamilton Bridge Road (SRC)	East Spencer Field Rd	Emerald Dr	Design and construction of 5,500feet of sidewalk on the north side of Hamilton Bridge Rd. from East Spencer Field to Crystal Creek subdivision. Funded in FY 18/19.

Table 9: FY 19 - 23 Transportation Alternatives Program (TAP) Project Priorities – Florida

FDOT Item- Segment	FY 19-23 Priority Ranking	Project Name	From	То	Description
4381142	1	Old Bagdad Highway (SRC)	Avalon Boulevard on the west to the entrance of County Optimist Park	East Side of Parkmore Plaza Drive to Highway 90	Project will construct 4,470 ft of 5' ft sidewalk on the north side of Old Bagdad Highway from Avalon Boulevard on the west to the entrance of County Optimist Park on the east. A 5 ft sidewalk will also go from Old Bagdad Highway south along the east side of Parkmore Plaza Drive to Highway 90. Construction funded in FY 21/22.
4407411	2	Tom King Bayou Pedestrian Bridge (SRC)	East Bayou Blvd CR 399		The East Bay Boulevard, CR 399 multi-use path is approximately 10 miles long stretching from US 98 on the southwest boundary to SR 87 on the northeast boundary. The Tom King Bayou Pedestrian Bridge is the last connection that will allow a safer interaction between the two sides for all disabled, elderly and youth populations. Construction funded in FY 20/21
NA	3	Pensacola Beach Ferry Service Landing Site (ESC)	Quietwater	Beach	Project will be for construction of landside and waterside facilities for the Ferry Landing site, this includes but is not limited to a dock additions, handrails, boat ramps, shade pavilions etc.
NA	4	Fairpoint to Shoreline Multi-use Pathway (SRC) ¹	Fairpoint Drive	Shoreline Drive	Project will form a collected loop for multi-use pathway and boardwalk trail on Shoreline Drive, Fairpoint Drive, and wetlands boardwalk trial south of Shoreline Drive in Gulf Breeze. 3.93 mile
NA	5	Henry Street (SRC)	Old Bagdad Hwy	Canal St	Sidewalk Design - Project is a sidewalk on the both sides of Henry Street (CR 191).5,250 ft.
NA	6	South Chemstrand Road (ESC)	Johnson Avenue	Nine Mile Road	This project will install sidewalks along Chemstrand Rd in Escambia County. The project length is approximately 1.0 miles and begins at Johnson Ave and ends at Nine Mile Rd (SR-10). This project will provide a connection to sidewalks on Johnson Ave
4335772	7	Saufley Field Road (ESC	Mobile Highway	Saufley Field Gate	Project will construct Sidewalks on both sides of Saufley Field Rd, CR-296. The project length is approximately 2.1 miles and begins at Mobile Hwy. SR-10A, and ends at the front gate of Naval Air Station Saufley Field. Design Funded in FY 14/15.

¹If Priority #4 (Fairpoint to Shorelline Multi-Use Pathway) is determined not to be acceptable for TAP funding, fund Priority #11 (Panhandle Trail/Military Trail) instead.

Table 9: FY 19 - 23 Transportation Alternatives Program (TAP) Project Priorities – Florida

FDOT Item- Segment	FY 19-23 Priority Ranking	Project Name	From	То	Description
NA	8	Perdido Key Drive (ESC	Perdido Key State Park Entrance	Theo Baars Bridge	This project will provide for construction of a ten' wide multi-use path on the north side of Perdido Key Dr. (SR 292) along with 5' concrete sidewalks on the south side connecting heavily developed areas on Perdido Key. 3.86 miles
NA	9	Olive Road Phase II(ESC)	Cody Lane	Davis Highway	This project will install sidewalks on the north side of Olive Rd (CR-290) in Escambia County. The project length is approximately 1.03 miles and begins at Cody Ln and ends at Davis Hwy (SR-291). Escambia County has recently completed construction on Olive Rd which included resurfacing, miscellaneous drainage and water main upgrades. Sidewalks were not included in the project due to budget constraints.
NA	10	Chemstrand Road (ESC)	Nine Mile Rd	Ten Mile Rd	Install sidewalks along both sides of Chemstrand Rd (CR-749) in Escambia County. The project length is approximately 1.0 mile and begins at Nine Mile Rd (SR-10) and ends at Ten Mile Rd.
NA	11	Panhandle Trail and Military Trail (SRC) ¹	Navarre Parkway	East River Drive	5,350 ft bike lanes on Panhandle Trail and 1,300 sidewalk on Military Trail
NA	12	Pace Lane (SRC)	Skipper Lane	Highway 90	Project will construct 1550 ft of 6' ft sidewalk along the west side of Pace Lane from Skipper Lane to US 90.
NA	13	Olive Road Phase I (ESC)	Palafox Street	Cody Lane	This project will install sidewalks on the north side of Olive Rd (CR-290) in Escambia County. The project length is approximately 1.3 miles and begins at Palafox St (CR-95A) and ends at Cody Ln.
NA	14	Dog Track Road (Esc)	Blue Angel Pkwy	Lillian Highway	This project will install paved shoulders along both sides of Dog Track Rd (CR-297) in Escambia County. The project length is approximately 2.06 miles and begins at Lillian Hwy (SR-30) and ends at Blue Angel Pkwy (SR-173).
NA	15	Stefani Road and Nine ½ Mile Road (ESC)	Stefani Road	Nine and One Half Mile Road	This project will install sidewalks on the east side of Stefani Rd between Nine Mile Rd and Nine & ½ Mile Rd (0.5 miles) in Escambia County. Sidewalks are also proposed along the north side of Nine & ½ Mile Rd between Pine Forest Rd and Stefani Rd (0.75 miles).
NA	16	Pace Lane (SRC)	Skipper Lane	Matthew Road	Project is for design only of a sidewalk on the west side of Pace Lane from the intersection of Skipper Lane to Mathew Road, southward for 3,350 LF

¹If Priority #4 (Fairpoint to Shorelline Multi-Use Pathway) is determined not to be acceptable for TAP funding, fund Priority #11 (Panhandle Trail/Military Trail) instead.

Table 10: FY 19 - 23 Committed Transportation Alternatives Program (TAP) Project Priorities – Alabama Not Subject to Priority Ranking

ALDOT Item- Segment	Project Name	From	То	Description
NA				

Table 11: FY 19 - 23 Transportation Alternatives Program (TAP) Project Priorities – Alabama

ALDDOT Item- Segment	FY 19-23 Priority Ranking	Project Name	From	То	Description
NA	1	Orange Beach Canal Road District Project (BAL)	SR 161	Foley Beach Express	Project will consist of two sections of new concrete sidewalk. Section One will construct 12,532 linear feet of concrete sidewalk along SR 180 and the West Florida Avenue right-of-way. Section Two will construct 1,223 linear feet of concrete sidewalk along the south side of SR 180 from West Florida Avenue to tie into an existing 6-foot wide concrete sidewalk.



Table 12: FY 19 - 23 Committed Bicycle & Pedestrian Projects – Florida Not Subject to Priority Ranking

DOT Item- Segment	Road Name	From	То	Mode	Recommended Facility Type/Improvement
N/A					

Table 13: FY 19 - 23 Bicycle & Pedestrian Project Priorities — Florida

FDOT Item- Segment	FY 19-23 Priority Ranking	Road Name	From	То	Mode	Recommended Facility Type/Improvement
4389081	1	SR 292 Perdido Key Dr. (ESC)	Park Entrance	Gongora Drive	Bike/Ped	Sidewalks/Multi-Use Path
4389082	2	SR 292 Perdido Key Dr. (ESC)	Alabama State Line	Park Entrance	Bike/Ped	Sidewalks/Multi-Use Path
4257455	3	Old Corry Field Road (CR 295A) Navy Blvd Alt. Bike Route (ESC)	SR 292 Barrancas Avenue	SR 30 (N. Navy Blvd.)	Bike/Ped	1.217 miles of Paved Shoulders
2186302	4	US 98 (ESC)	New Warrington Road	Bayou Chico Bridge	Pedestrian	1.326 miles of Bicycle/Pedestrian Features
NA	5	Davis Highway (ESC)	Fairfield Drive	Schubert Drive	Bicycle	2.785 miles, Designate bike lane if possible or re-stripe for wide outside lane
NA	6	9 th Avenue (ESC)	Creighton Road	Bayou Boulevard	Bicycle	2.041 miles, Designated bike lane if possible or re-stripe for wide outside lane
NA	7	9 th Avenue (ESC)	Cervantes Street	Bayfront Parkway	Bicycle	0.858 miles Designated bike lane if possible or re-stripe for wide outside lane
NA	8	Sorrento Road/ Gulf Beach Highway (ESC)	CR 297	Patton Drive	Pedestrian	3.75 miles Sidewalks both sides
NA	9	Johnson Avenue (ESC)	US 29	Olive Road	Bike	6.135 miles Paved shoulders
NA	10	Langley Avenue (ESC)	Scenic Heights Elementary School	Leesway Boulevard	Pedestrian	Medians and pedestrian crossing
		US 20 Culf Islanda National	3 Mile Bridge	Fairpoint Drive	Bicycle	2.07 miles Paved with shoulders and
NA	11	US 98 Gulf Islands National Seashore Eastbound alternative	Fairpoint Drive	Sunset Drive		
IVA	11	route (SRC)	Sunset Drive	Shoreline Drive	ысусте	signage
	<u> </u>	10010 (5.15)	Shoreline Drive	US 98		
		US 98 Gulf Islands National	McClure	AcClure Joachim		
NA		Seashore Westbound alternative	Joachim	Daniel	Bicycle	0.931 miles Paved with shoulders and signage
INA		route (SRC)	N. on Daniel / Kenilworth	Northcliff		
	<u> </u>		Northcliff	US 98		
		Park Ave (SRC)	SR 89	Byrom Street	Pedestrian	.505 miles sidewalks north side
NA	NA 13 Park Ave (SRC		Byrom Street	SR 87	Pedestrian	0.27 miles Sidewalks south side
			SR 87	Blackwater Heritage Trail	Pedestrian	.073 miles sidewalks on both sides

Table 13: FY 19 - 23 Bicycle & Pedestrian Project Priorities — Florida

FDOT Item- Segment	FY 19-23 Priority Ranking	Road Name	From	То	Mode	Recommended Facility Type/Improvement
N/A	14	Creighton Road SR 742 (ESC)	Plantation Road	Davis Highway	Bicycle	Restripe Candidate
NA	15	Garden/Alcaniz SR 30 (US 98) (ESC)	Tarragona Street	Gregory Street	Bicycle	Road Diet Candidate
NA	16	12th Avenue (ESC)	Fairfield Drive	Bayou Boulevard	Bicycle	Restripe Candidate
NA	17	E Street CR 443 (ESC)	Cross Street	Texar Drive	Bicycle	Restripe Candidate
NA	18	SR 95 (US 29) (ESC)	Pace Boulevard/SR 292	Brent Lane/SR 296	Bicycle	Restripe Candidate
NA	19	Saufley Field Road CR 296 (ESC)	Muldoon Road	Mobile Highway	Bicycle	Restripe Candidate
NA	20	Gulf Beach Highway SR 292 (ESC)	Fairfield Drive/SR 727	Navy Boulevard/SR 295	Bicycle	Restripe Candidate
NA	21	9th Avenue (SR 289) (ESC)	Bayou Boulevard/SR 296	Langley Avenue	Pedestrian	Add Sidewalk (Minor Regrading)
NA	22	17th Avenue (ESC)	Bayfront Parkway	South of RR Tracks	Pedestrian	Add Sidewalk (Minor Regrading)
NA	23	Fairfield Drive (SR 295) (ESC)	New Warrington Road	"W" Street/CR 453	Pedestrian	Add Sidewalk (Minor Regrading)
NA	24	Scenic Highway SR 10A(US 90) (ESC)	Strong Street	Hyde Park Road	Pedestrian	Add Sidewalk (Minor Regrading)
NA	25	SR 10 (US 90) (SRC)	SR 281/Avalon Boulevard	SR 87/Stewart Street	Bicycle	Restripe Candidate
NA	26	Chiefs Way (SR 294) (ESC)	SR 295/New Warrington Road	US 98/Navy Boulevard	Bicycle	Add Paved Shoulders - Minor
NA	27	Garden Street/Alcaniz SR 30 (US 98) (ESC)	Tarragona Street	Gregory Street	Pedestrian	Add Sidewalk (Minor Regrading)
NA	28	Chiefs Way (SR 294) (ESC)	SR 295/New Warrington Road	US 98/Navy Boulevard	Pedestrian	Add Sidewalk (Minor Regrading)
NA	29	Chase Street/1 Way EB (Bus US 98) (ESC)	North Palafox Street	9th Avenue	Pedestrian	Add Sidewalk (Minor Regrading)
NA	30	E Burgess Road (SR 742) (ESC)	Plantation Road	Davis Highway/SR 291	Bicycle	Add Paved Shoulders - Major
NA	31	Bayou Boulevard & Perry Avenue (ESC)	Hyde Park Road	Baldwin Avenue	Bicycle	Add Paved Shoulders - Minor
NA	32	Bayou Boulevard & Perry Avenue (ESC)	Hyde Park Road	Baldwin Avenue	Pedestrian	Add Sidewalk (Minor Regrading)
NA	33	17th Avenue (ESC)	Bayfront Parkway	South of RR Tracks	Bicycle	DCSN
NA	34	Fairfield Drive (SR 727) (ESC)	Bruce St	Mobile Highway/US 90	Bicycle	Add Paved Shoulders – Minor

Table 13: FY 19 - 23 Bicycle & Pedestrian Project Priorities — Florida

FDOT Item- Segment	FY 19-23 Priority Ranking	Road Name	From	То	Mode	Recommended Facility Type/Improvement
NA	35	17th Avenue (ESC)	S of RR Tracks	Cervantes Street/US 90	Bicycle	DCSN
NA	36	W Burgess Road (SR 742) (ESC)	SR 95/Pensacola Boulevard	CR 95A/Old Palafox Highway	Bicycle	Add Paved Shoulders - Major
NA	37	Navy Boulevard (SR 295) (ESC)	Bayou Grande Bridge NE	SR 292/Barrancas Avenue	Pedestrian	Add Sidewalk (Minor Regrading)
NA	38	12th Avenue (ESC)	Fairfield Drive	Bayou Boulevard	Pedestrian	Add Sidewalk (Minor Regrading)
NA	39	Bayou Boulevard & Perry Avenue (ESC)	Baldwin Avenue	DuPont Drive	Bicycle	Add Paved Shoulders - Minor
NA	40	Davis Highway (SR 291) (ESC)	University Parkway	Nine Mile Road/US 90A	Pedestrian	Add Sidewalk (Minor Regrading)
NA	41	Lillian Highway (SR 298) (ESC)	Blue Angel Parkway/SR 173	Fairfield Drive/SR 727	Bicycle	Add Paved Shoulders - Major
NA	42	9th Avenue (SR 289) (ESC)	Dunmire Street	Beau Terra Lane	Bicycle	DCSN
NA	43	Jackson Street (CR 298A) (ESC)	"W" Street	Pace Boulevard	Bicycle	Add Paved Shoulders - Minor
NA	44	Fairfield Drive (SR 727) (ESC)	Bruce Street	Mobile Highway/US 90	Pedestrian	Add Sidewalk (Minor Regrading)
NA	45	Saufley Field Road (CR 296) (ESC)	Blue Angel Parkway	Muldoon Road	Pedestrian	Add Sidewalk (Minor Regrading)
NA	46	Oriole Beach Road (SRC)	Palm Rd	US 98	Bicycle	DCSN
NA	47	Scenic Highway SR 10A(US 90) (ESC)	I-10/SR 8	Baybrook Drive	Pedestrian	Add Sidewalk (Major Regrading)
NA	48	Bayou Boulevard & Perry Avenue (ESC)	Baldwin Avenue	DuPont Drive	Pedestrian	Add Sidewalk (Minor Regrading)
NA	49	Sorrento Road (SR 292) (ESC)	Gulf Beach Highway	Doug Ford Drive	Bicycle	Add Paved Shoulders - Major
NA	50	Main Street (ESC)	Baylen Street	Tarragona Street	Bicycle	DCSN
NA	51	E Street (CR 443) (ESC)	Yonge Street	Cross Street	Bicycle	DCSN
NA	52	Fairfield Drive (SR 295) (ESC)	Davis Highway	SR 289/9th Avenue	Bicycle	DCSN
NA	53	E Burgess Road (SR 742) (ESC)	Plantation Road	Davis Highway/SR 291	Pedestrian	Add Sidewalk (Major Regrading)
NA	54	Gregory Street/1 Way WB (US 98) (ESC)	9th Street	Bayfront Parkway/Chase Street	Pedestrian	Add Sidewalk (Minor Regrading)
NA	55	Olive Road (SR 290) (ESC)	9th Avenue/SR 289	Scenic Highway/SR 10A	Pedestrian	Add Sidewalk (Minor Regrading)
NA	56	Navy Boulevard (SR 295) (ESC)	US 98	SR 295/New Warrington Road	Bicycle	DCSN
NA	57	W Street (CR 453) (ESC)	Cervantes Street	Fairfield Drive	Pedestrian	Add Sidewalk (Minor Regrading)

Table 13: FY 19 - 23 Bicycle & Pedestrian Project Priorities – Florida

FDOT Item- Segment	FY 19-23 Priority Ranking	Road Name	From	То	Mode	Recommended Facility Type/Improvement
NA	58	Bauer Road (CR 293) (ESC)	Sorrento Road	Meadson Road	Pedestrian	Add Sidewalk (Major Regrading)
NA	59	New Warrington Road (SR 295) (ESC)	US 98/Navy Boulevard	Martha Lane	Bicycle	Add Paved Shoulders - Minor
NA	60	Mobile Highway SR 10A (US 90) (ESC)	Bellview Avenue	Pine Forest Road/CR 297	Pedestrian	Add Sidewalk (Major Regrading)
NA	61	Sorrento Rd /Gulf Beach Hwy SR 292 (ESC)	Blue Angel Parkway/SR 173	Dog Track Road	Bicycle	Add Paved Shoulders - Major
NA	62	SR 30 (US 98) (SRC)	Fairpoint Drive	Bay Bridge Drive	Bicycle	DCSN
NA	63	Main Street (ESC)	"A" Street	Baylen Street	Pedestrian	Add Sidewalk (Minor Regrading)
NA	64	Bayou Boulevard & Perry Avenue (ESC)	Cervantes Street/US 90	Hyde Park Road	Pedestrian	Add Sidewalk (Minor Regrading)
NA	65	New Warrington Spur (SR 295) (ESC)	Martha Lane	Mobile Highway Interchange	Pedestrian	Add Sidewalk (Minor Regrading)
NA	66	Jackson Street (CR 298A) (ESC)	"W" Street	Pace Boulevard	Pedestrian	Add Sidewalk (Minor Regrading)
NA	67	SR 95 (US 29) (ESC)	Tree Street	Morris Avenue	Pedestrian	Add Sidewalk (Minor Regrading)
NA	68	Olive Road (SR 290) (ESC)	Davis Highway/SR 291	Kipling Street	Pedestrian	Add Sidewalk (Major Regrading)
NA	69	Mobile Highway SR 10A (US 90) (ESC)	Massachusetts Avenue	Saufley Field Road/CR 296	Pedestrian	Add Sidewalk (Major Regrading)
NA	70	Jackson Street(CR 298A) (ESC)	Pace Boulevard	"A" Street	Pedestrian	Add Sidewalk (Minor Regrading)
NA	71	Pensacola Beach Boulevard CR 399 (ESC)	North end of Bob Sikes Bridge	Via de Luna Drive	Pedestrian	Add Sidewalk (Minor Regrading)
NA	72	W Burgess Road (SR 742) (ESC)	SR 95/Pensacola Boulevard	CR 95A/Old Palafox Highway	Pedestrian	Add Sidewalk (Major Regrading)
NA	73	E Burgess Road (SR 742) (ESC)	Confederate Drive	Creighton Road	Pedestrian	Add Sidewalk (Major Regrading)
NA	74	Davis Highway (SR 291) (ESC)	Brent Lane/SR 296	Burgess Road/SR 742	Pedestrian	Add Sidewalk (Minor Regrading)
NA	75	Fairfield Drive (SR 727) (ESC)	65th Avenue	Bruce Street	Pedestrian	Add Sidewalk (Minor Regrading)
NA	76	E Burgess Road (SR 742) (ESC)	Sanders Street	Lanier Drive	Pedestrian	Add Sidewalk (Major Regrading)

Table 14: FY 19 - 23 Committed Bicycle & Pedestrian Project Priorities – Alabama Not Subject to Priority Ranking

ALDOT Item-Segment	Road Name	From	То	Mode	Recommended Facility Type/Improvement
100060029	SR 42 (Alabama US 98) (BAL)	Barclay Avenue	Alabama State Line	Bicycle	Add Paved Shoulders – Major Funded FY 18/19



Table 15: FY 19 - 23 Bicycle & Pedestrian Project Priorities – Alabama

ALDOT Item Segment	FY 19-23 Priority Ranking	Road Name	From	То	Mode	Recommended Facility Type/Improvement
100063403 100063404	1	CR 99 (BAL)	Carrier Drive	Spanish Cove Drive	Bicycle	Add Paved Shoulders (Major Regrading)
100063634 100063640	2	CR 99 (BAL)	CR 91	Carrier Drive	Bicycle	Add Paved Shoulders (Major Regrading)
100063635 100063641	3	SR 42 Alabama US 98 (BAL)	Hillcrest Road	Barclay Avenue	Bicycle	Add Paved Shoulders – Major
N/A	4	SR 42 Alabama US 98 (BAL)	Barclay Avenue	Alabama State Line	Pedestrian	Add Sidewalk (Major Regrading)
N/A	5	CR 99 (BAL)	Carrier Drive	Spanish Cove Drive	Pedestrian	Add Sidewalk (Major Regrading)
N/A	6	SR 42 Alabama US 98 (BAL)	SR 91 Sycamore	Hillcrest Road	Bicycle	Add Paved Shoulders – Major
N/A	7	SR 42 Alabama US 98 (BAL)	Hillcrest Road	Barclay Avenue	Pedestrian	Add Sidewalk (Major Regrading)
N/A	8	CR 91 (BAL)	CR 99	US 98	Pedestrian	Add Sidewalk (Major Regrading)
N/A	9	SR 42 Alabama US 98 (BAL)	SR 91 Sycamore	Hillcrest Road	Pedestrian	Add Sidewalk (Major Regrading)
N/A	10	CR 99 (BAL)	CR 91	Carrier Drive	Pedestrian	Add Sidewalk (Major Regrading)

Table 16: FY 19 - 23 Escambia County Public Transportation Priorities Listed by Grant

FDOT Item Segment#	Funding Source	%	Project Description	Proposed FY 19 2018-2019	Proposed FY 20 2019-2020	Proposed FY 21 2020-2021	Proposed FY 22 2021-2022	Proposed FY 23 2022-2023
NA	TD – Escambia Trip & Equip Local Funds	90% 10%	Provide non sponsored trips and/or capital equipment to the trans disadv	666,815 74,091	666,815 74,091	666,815 74,091	666,815 74,091	666,815 74,091
NA	TD – Escambia Planning	100%	Planning agency duties for trans disadv planning related service	25,275	25,275	25,275	25,275	25,275
421717	FTA 5305 State Local Funds	80% 10% 10%	FL-AL TPO Planning grant funds	137,184 17,148 17,148	137,184 17,148 17,148	137,184 17,148 17,148	137,184 17,148 17,148	137,184 17,148 17,148
429262-1	FTA 5307 Toll Revenue Credit	80% 20%	Capital – prev. maint, replacement vehicles, expansion vehicles, signage, shelters, transit centers, misc. equip, security and training	1,200,000 300,000	1,200,000 300,000	2,200,000 550,00	2,200,000 550,000	2,200,000 550,000
421733-1 ¹	FTA 5307 FLEX Toll Revenue Credit	80% 20%	Capital – prev. maint, replacement vehicles, expansion vehicles, signage, shelters, transit centers, misc. equip, security and training	300,000 75,000	300,000 75,000	300,000 75,000	300,000 75,000	300,000 75,000
430995-3	FTA 5307 Local Funds	50% 50%	Operating Assistance (Operating costs for equipment and facilities & JARC Projects)	2,000,000 2,000,000	2,000,000 2,000,000	1,000,000 1,000,000	1,000,000 1,000,000	1,000,000 1,000,000

¹Federal funds of \$300,000 correspond to the Non-SIS Priority 4 in Table 2.

Table 16: FY 19 - 23 Escambia County Public Transportation Priorities Listed by Grant

FDOT Item Segment#	Funding Source	%	Project Description	Proposed FY 19 2018-2019	Proposed FY 20 2019-2020	Proposed FY 21 2020-2021	Proposed FY 22 2021-2022	Proposed FY 23 2022-2023
430995-4	FTA 5339 Toll Revenue Credit	80% 20%	Capital – bus and bus related facilities	300,084 75,021	300,084 75,021	300,084 75,021	300,084 75,021	300,084 75,021
430995-2	FTA 5310 State Local Funds	80% 10% 10%	Capital – Enhanced Mobility of Seniors and Individuals with Disabilities	348,400 43,550 43,550	350,000 43,750 43,750	350,000 43,750 43,750	350,000 43,750 43,750	350,000 43,750 43,750
430995-2	FTA 5310 Local Funds	50% 50%	Operating – Enhanced Mobility of Seniors and Individuals with Disabilities	350,000 350,000	350,000 350,000	350,000 350,000	350,000 350,000	350,000 350,000
422257-1	FDOT Block Grant Local Funds	50% 50%	Operating Assistance – Block Grant	830,000 830,000	830,000 830,000	830,000 830,000	830,000 830,000	830,000 830,000
NA	FDOT 5311 State Local Funds	80% 10% 10%	Capital – Rural Assistance	185,958 23,245 23,245	185,958 23,245 23,245	185,958 23,245 23,245	185,958 23,245 23,245	185,958 23,245 23,245
421368-2	FDOT 5311 Local Funds	50% 50%	Operating – Rural Assistance	230,000 230,000	230,000 230,000	230,000 230,000	230,000 230,000	230,000 230,000
422260-1	FDOT	100%	Urban Corridor	420,000	434,059	447,081	450,000	450,000

Table 17: FY 19 - 23 Santa Rosa County Public Transportation Priorities Listed by Grant

FDOT Item Segment#	Funding Source	%	Project Description	Proposed FY 19 2018-2019	Proposed FY 20 2019-2020	Proposed FY 21 2020-2021	Proposed FY 22 2021-2022	Proposed FY 23 2022-2023
NA	TD – Santa Rosa T&E Local Funds	90% 10%	Provide non sponsored trips and/or capital equipment to the trans disadv	395,107 43,901	395,107 43,901	395,107 43,901	395,107 43,901	395,107 43,901
NA	TD – Santa Rosa Planning	100%	For planning agency to provide trans disadv planning related service	22,177	22,177	22,177	22,177	22,177
421371-3	FTA 5310 State Local Funds	80% 10% 10%	Capital – Enhanced Mobility of Seniors and Individuals with Disabilities	150,000 18,750 18,750	150,000 18,750 18,750	150,000 18,750 18,750	150,000 18,750 18,750	150,000 18,750 18,750
421371-2	FDOT 5311 Local Funds	50% 50%	Operating – Rural Assistance	130,000 130,000	130,000 130,000	130,000 130,000	130,000 130,000	130,000 130,000

Priority Ranking	FDOT Item- Segment	Description	Local	FDOT	FAA/Federal	Total
1	4357176	Construct Hangar Improvements	1,099,600	1,099,600		2,199,200
2	4296094	Design/Construct Parallel Taxiway Extension - SE quadrant	750,000	750,000	2,760,000	4,260,000
3	4296095	Runway 17/35 Extension – Environmental Assessment	750,000	750,000		1,500,000
4	ТВА	Purchase Replacement ARFF Vehicle	35,000		665,000	700,000
5	ТВА	ARFF Rehabilitation	40,000		360,000	400,000
6	4074361	Airfield Pavement and Lighting (LED) Rehabilitation - Design	15,000		135,000	150,000
		FY 19 Total	2,689,600	2,599,600	3,920,000	9,209,200

Priority Ranking	FDOT Item- Segment	Description	Local	FDOT	FAA/Federal	Total
1	4357173	ILS/GPS Approach Runway 17/35 Extension	50,000	50,000	900,000	1,000,000
2	4357176	Construct Hangar Improvements	7,500,000	7,500,000		15,000,000
3	TBA	Airfield Pavement and Lighting (LED) Rehabilitation – Construction	155,500		1,399,500	1,555,000
4	ТВА	Taxiway A Rehabilitation - Design	2,500		22,500	25,000
5	ТВА	Taxiway B Rehabilitation - Design	2,500		22,500	25,000
		FY 20 Total	7,710,500	7,550,000	2,344,500	17,605,000

Priority Ranking	FDOT Item- Segment	Description	Local	FDOT	FAA/Federal	Total
1	4357175	Relocate Helicopter Operations	84,600	84,600	1,530,000	1,699,200
2	ТВА	Taxiway A Rehabilitation Phase I – Construction	236,900		2,132,100	2,369,000
3	TBA	Rehabilitate SW Apron - Design	200,000			200,000
		FY 21 Total	521,500	84,600	3,662,100	4,268,200



Priority Ranking	FDOT Item- Segment	Description	Local	FDOT	FAA/Federal	Total
1	ТВА	Taxiway B Rehabilitation Phase II - Construction	236,100		2,124,900	2,361,000
2	ТВА	Rehabilitate SW Apron – Construction	125,000	125,000	2,250,000	2,500,000
3	TBA	GA Industrial Apron - Design	30,000		270,000	300,000
4	TBA	GA Ramp Expansion - Design	30,000		570,000	600,000
5	ТВА	Runway 8/26 Pavement Rehabilitation – Design/Bid	650,000	650,000	11,700,000	13,000,000
		FY 22 Total	1,071,100	775,000	16,914,900	18,761,000

Table 18: FY 19 - 23 Pensacola International Airport Aviation Project Priorities 2023

Priority Ranking	FDOT Item- Segment	Description	Local	FDOT	FAA/Federal	Total
1	TBA	Runway 17/35 Extension - Design	750,000	750,000		1,500,000
2	ТВА	Taxiway C & D Rehabilitation - Design	25,000	25,000		50,000
3	TBA	Industrial Apron - Construction	500,000	500,000	9,000,000	10,000,000
4	ТВА	GA Ramp Expansion - Construction	150,000	150,000	2,700,000	3,000,000
		FY 23 Total	1,425,000	1,425,000	11,700.000	14,550,000

Table 19: FY 19 - 23 Peter Prince Airport Aviation Project Priorities

Priority	FDOT Item- Segment	Description	Local	FDOT	FAA	Total
1	TBA	Construct three (3) new east apron T hangar Access taxilanes	39,000	39,000	702,000	780,000
2	TBA	Construct parking area (adjacent to existing East apron - Hangar Area)	13,600	54,000		67,600

Priority	FDOT Item- Segment	Description	Local	FDOT	FAA	Total
1	ТВА	Construct T Hangar (20 units) & apron	356,600	1,426,400		1,783,000
2	TBA	Rehabilitate/Replace Airfield Signage	2,500	2,500	45,000	50,000

Priority	FDOT Item- Segment	Description	Local	FDOT	FAA	Total
1	TBA	Rehabilitation / Widening of Existing East Taxiways	55,000	55,000	990,000	1,100,000
2	TBA	Renovate Existing FBO facilities on West Apron)	15,000	15,000	270,000	300,000

Table 19: FY 19 - 23 Peter Prince Airport Aviation Project Priorities 2022

Priority	FDOT Item- Segment	Description	Local	FDOT	FAA Total	
1	ТВА	Rehabilitation and Widening of Existing West Taxiway	91,855	91,855	1,653,390	1,837,100

Priority	FDOT Item- Segment	Description	Local	FDOT	FAA	Total
1	ТВА	Construction of Runway Shoulders	33,,313	33,313	599,625	666,251
2	ТВА	Construction of Corporate hangar Access Taxiway	36,000	144,000		180,000

Table 20: FY 19 - 23 Port of Pensacola Seaport Project Priorities

2019

Project Priority	' Project Description		CITY	TBD	Estimated Cost
1	No Projects Identified				

2020

Project Priority	Project Description	FSTED	CITY	TBD	Estimated Cost
1	Berth 6 Rehabilitation - Construction Phases II &		TBD	5,000,000	5,000,000
2	Dredging of Berths 1, 2, 3, 5, 6	500,000	TBD		500,000
3	Rail Line and Switch Replacement		TBD	500,000	500,000

FSTED = Florida Seaport Transportation Economic Development Council TBD=To Be Determined
Please note the city share is estimated. Exact Cost to be determined.

Table 20: FY 19 - 23 Port of Pensacola Seaport Project Priorities

2021

Project Priority	Project Description	FSTED	CITY	TBD	Estimated Cost
1	Berth 6 Rehabilitation - Construction Phases II &		TBD	5,000,000	5,000,000
2	Berthe 5 Condition Assessment	250,000	62,500		312,500
3	Rail Line and Switch Replacement		TBD	500,000	500,000

2022

Project Priority	Project Description	FSTED	CITY	TBD	Estimated Cost
1	Berth 5 Rehabilitation - Design Phase		TBD	TBD	TBD

2023

Project Priority	Project Description	FSTED	CITY	TBD	Estimated Cost
1	Berthe 5 Rehabilitation – Construction Phase		TBD	TBD	TBD

FSTED = Florida Seaport Transportation Economic Development Council TBD=To Be Determined

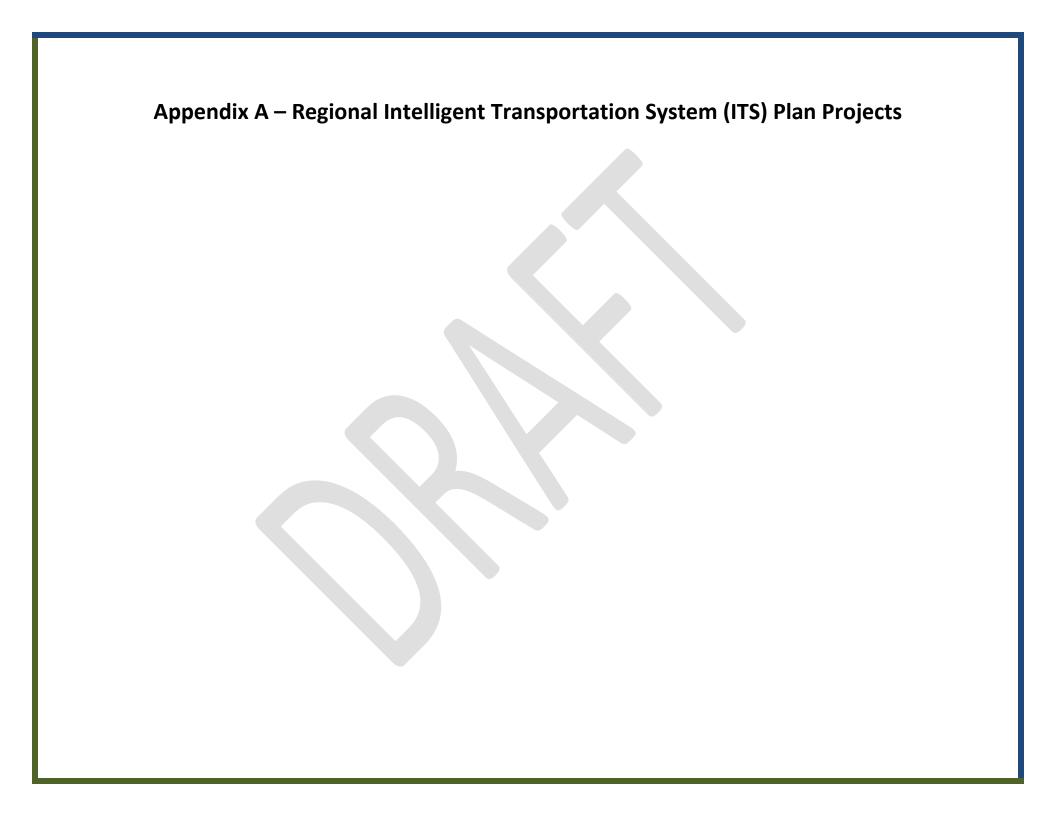
Please note the city share is estimated. Exact Cost to be determined

Table 21: FY 19 - 23 Bridge Replacement Project Priorities Not Subject to Priority Ranking

Project Name	From	То	Phases in Green are Cost Feasible with State/Federal Funds in the 2040 LRTP - Red phases are NOT Cost Feasible with State/Federal Funds	Improvement
			PD&E Study – Complete	
US98 (SR 30) Phillip D. Beall Sr. Bridge	dge Pensacola	Gulf Breeze	Design – Underway	Replacement of existing
(ESC/SRC)			ROW – Complete	bridge with a 6 lane facility
			Construction – Underway	

Table 22: FY 19 - 23 Congestion Mitigation and Air Quality (CMAQ) Project Priorities

FDOT Item-Segment	em-Segment FY 19-23 Description		Estimated Costs
NA	1	Northwest Florida Clean Cities Coalition Support staffing of the coalition by the TPO, development of a 5 year Implementation Plan and application for designation as a Clean Cities Coalition by the U.S. Dept. of Energy.	\$50,000
NA	2	TPO Alternatives Fuel Initiative This initiative provides for the conversion of fleets within the TPO region to alternative fuels (CNG, biofuel, electric, etc.) as well as the provision of fuel delivery infrastructure.	\$200,000
NA	3	TPO Commuter Services Program Funds support administration of the Program by the TPO, software maintenance, outreach and other promotional efforts.	\$75,000















PREPARED BY ATKINS

November 23, 2015 Version 3.0













PREPARED BY ATKINS

November 23, 2015 Version 3.0

TMC Modifications Escambia

Description:	Unit:	Quantity:	Note:	Unit Price	e:	Total:	
Video Monitor Wall	EA	1		\$	50,000.00	\$	50,000.00
Workstations and Printers	EA	1		\$	4,000.00	\$	4,000.00
Network Wiring/Equipment	LS	1		\$	26,000.00	\$	26,000.00
Electrical/Lighting Modifications	LS	1		\$	15,000.00	\$	15,000.00
Arch/Mechanical Modifications	LS	1		\$	30,000.00	\$	30,000.00
Workstation Consoles	LS	1		\$	4,000.00	\$	4,000.00
Software Licenses	LS	1		\$	20,000.00	\$	20,000.00
Building Permits	LS	1		\$	5,000.00	\$	5,000.00
Servers and Central Management Software	LS	1		\$	-	\$	-
						\$	154,000.00

Pensacola

101-1 999-25

Description :	Unit: Quantity:	Note:	Unit Price:	Total:
Video Monitor Wall	EA	1	\$ 50,000.00	\$ 50,000.00
Workstations and Printers	EA	1	\$ 4,000.00	\$ 4,000.00
Network Wiring/Equipment	LS	1	\$ 26,000.00	\$ 26,000.00
Electrical/Lighting Modifications	LS	1	\$ 20,000.00	\$ 20,000.00
Arch/Mechanical Modifications	LS	1	\$ 45,000.00	\$ 45,000.00
Workstation Consoles	LS	1	\$ 4,000.00	\$ 4,000.00
Software Licenses	LS	1	\$ 20,000.00	\$ 20,000.00
Building Permits	LS	1	\$ 5,000.00	\$ 5,000.00
Servers and Central Management Software	LS	1	\$ -	\$ -
				\$ 174,000.00
TMC SubTotal				\$ 328,000.00
Mobilization	LS	1	\$ 32,800.00	\$ 32,800.00
Contingency Amount - Initial	LS	1	\$ 36,080.00	\$ 36,080.00
TMC Modifications Total				\$ 396,880.00



Intersections:











ESCAMBIA/SANTA ROSA COUNTY REGIONAL ATMS MASTERPLAN QUANITITES - Per Network Ring

PREPARED BY ATKINS

November 23, 2015 Version 3.0

Ring No. 1/2

	mersections.		
1	SR-30/SR-196/Bayfront Pkwy at 17th Ave	13	US-29/SR-95/Palafox St at Blount St
2	SR-30/Chase St at SR-196/Bayfront Pkwy	14	US-29/SR-95/Palafox St at Jordan St
3	SR-30/Chase St at US-98/9th Ave	15	US-29/SR-95/Palafox St at Maxwell St
4	Chase St at Tarragona St	16	US-29/SR-95/Palafox St at Cross St/Le
5	Chase St at Palafox St	17	SR-291/DR MLK JR Dr at Blount St
6	Chase St at Baylen St	18	Blount St at Davis Hwy
7	Gregory St at Taragona St	19	Blount St at SR-289/9th Ave
8	Gregory St at Palafox St	20	Jordan St at SR-289/9th Ave
9	Gregory St at 9th Ave	21	SR-291/DR MLK JR Dr at Maxwell St
10	Gregory St at Alcaniz St	22	SR-291/DR MLK JR Dr at SR-752/Texar
11	Wright St at Palafox St	23	SR-752/Texar Dr at Davis Hwy
12	US-29/SR-95/Palafox St at Blount St	24	SR-752/Texar Dr at SR-289/9th Ave

14	US-29/SR-95/Palafox St at Jordan St
15	US-29/SR-95/Palafox St at Maxwell St
16	US-29/SR-95/Palafox St at Cross St/Leonard St
17	SR-291/DR MLK JR Dr at Blount St
18	Blount St at Davis Hwy
19	Blount St at SR-289/9th Ave
20	Jordan St at SR-289/9th Ave
21	SR-291/DR MLK JR Dr at Maxwell St
22	SR-291/DR MLK JR Dr at SR-752/Texar Dr
23	SR-752/Texar Dr at Davis Hwy
24	SR-752/Texar Dr at SR-289/9th Ave

		Existing Under Phase I (not replaced):
25 SR-752/Texar Dr at 12th Ave	1	US-29/SR-95/Palafox St at SR-752/Texar Dr (**MH)

Pay Item Number:	Description:	Unit:	Quantity:	Note:		Unit Price:	Total:
630-2-11	Conduit, F&I, Open Trench	LF	8686		Ş	5.33	\$ 46,294.60
630-2-12	Conduit, F&I, Directional Bore	LF	17371		Ş	11.60	\$ 201,507.47
630-2-15	Conduit, F&I, Bridge Mount	LF	2916		Ç	16.51	\$ 48,143.16
633-1-114	Fiber Optic Cable, F&I, Overhead, 144 Fibers	LF	3801		Ç	3.15	\$ 11,973.15
633-1-124	Fiber Optic Cable, F&I, Underground, 144 Fibers	LF	31707		Ç	2.81	\$ 89,096.67
633-2-31	Fiber Optic Connection, Install, Splice	EA	244		Ç	49.53	\$ 12,085.32
633-3-11	Fiber Optic Connection Hardware, F&I, Splice Enclosure	EA	25		Ç	916.75	\$ 22,918.75
633-3-12	Fiber Optic Connection Hardware, F&I, Splice Tray	EA	37		Ç	99.05	\$ 3,664.85
633-3-15	Fiber Optic Connection Hardware, F&I, Preterminated Patch Panel	EA	25		Ç	238.82	\$ 5,970.50
635-2-12	Pull & Splice Box, F&I, 24"X36" Cover Size	EA	13		Ç	858.43	\$ 11,159.59
635-2-13	Pull & Splice Box, F&I, 30" X 60" Rectangular or 36" Round Cover Size	EA	25		Ç	1,478.04	\$ 36,951.00
635-3-12	Junction Box, F&I, Mounted	EA	4		Ç	842.56	\$ 3,370.24
639-1-122	Electrical Power Service, F&I, Underground	EA	25		Ç	1,210.61	\$ 30,265.25
639-3-11	Electrical Service Disconnect, F&I, Pole Mount	EA	25		Ç	896.74	\$ 22,418.50
641-2-12	Prestressed Concrete Pole, F&I, Type P-II Service Pole	EA	25		Ç	737.36	\$ 18,434.00
670-5-112	Traffic Controller Assembly, F&I, NEMA, 2 Preemption Plan	AS	25		Ç	22,500.00	\$ 562,500.00
682-1-11	ITS CCTV Camera, F&I, Dome Enclosure - Pressurized	EA	13		Ç	9,450.00	\$ 122,850.00
684-1-1	Managed Field Ethernet Switch, F&I	EA	25		Ş	2,360.68	\$ 59,017.00
101-1	Mobilization	LS	\$ 65,431.00				
102-1	Maintenance of Traffic	LS	\$ 65,431.00				
677-1-11	Equipment Shelter - Master Hub	EA	\$ 25,000.00				
999-25	Contingency Amount Initial		\$ 146,448.21				
				Ring Total:			\$ 1,610,930.26













PREPARED BY ATKINS

November 23, 2015 Version 3.0

Ring No. 3/4

	-			
Ir	ıteı	rse	ctio	ons:

2 US-90/SR-10A/Cerbantes St at 17th St

3 US-90/SR-10A/Cerbantes St at 12th St

4 US-90/SR-10A/Cerbantes St at SR-289/9th Ave

5 US-90/SR-10A/Cerbantes St at Davis Hwy

6 US-90/SR-10A/Cerbantes St at Dr. MLK Jr Dr

7 US-90/SR-10A/Cerbantes St at Hayne St

8 US-90/SR-10A/Cerbantes St at US-29/SR-95/Palafox St

9 US-90/SR-10A/Cerbantes St at I-110 (SB)

10 US-90/SR-10A/Cerbantes St at Baylen St

11 US-90/SR-10A/Cerbantes St at Spring St 12 US-90/SR-10A/Cerbantes St at A St

13 US-90/SR-10A/Cerbantes St at CR-443/E St

14 US-90/SR-10A/Cerbantes St at SR-292/Pace Blvd

15 US-90/SR-10A/Cerbantes St at T St

16 US-90/SR-10A/Cerbantes St at CR-453/W St

17 US-90/SR-10A/Cerbantes St at Shoemaker St

18 US-90/SR-10A/Cerbantes St at Green St

19 CR-443/E St at Avery St

20 CR-443/E St at Jordan St

21 CR-443/E St at Leonard St

22 CR-443/E St at Moreno St

23 SR-292/Pace Blvd at Jackson St

24 SR-292/Pace Blvd at Jordan St

25 SR-292/Pace Blvd at St Mary Ave

26 CR-453/W St at Jackson St

27 CR-453/W St at Moreno St

28 CR-453/W St at Avery St

29 CR-453/W St at Scott St **30** CR-295A/Old Corry Field Rd at SR-294/Chiefs Way

31 Palafox St at Main St (MH**)

32 Business US-98/SR-30/Navy Blvd at CR-295A/Old Corry Field Rd

33 Business US-98/SR-30/Navy Blvd at SR-294/Chiefs Way

34 Business US-98/SR-30/Navy Blvd at CR-453/W St

35 Business US-98/SR-30/Navy Blvd at SR-292/Pace Blvd

36 Business US-98/SR-30/Garden St at E St

Pay Item Number:	Description:	Unit:	Quantity:	Note:
630-2-11	Conduit, F&I, Open Trench	LF	20894	
630-2-12	Conduit, F&I, Directional Bore	LF	41787	
630-2-15	Conduit, F&I, Bridge Mount	LF	6861	
633-1-114	Fiber Optic Cable, F&I, Overhead, 144 Fibers	LF	17263	
633-1-124	Fiber Optic Cable, F&I, Underground, 144 Fibers	LF	72681	
633-2-31	Fiber Optic Connection, Install, Splice	EA	320	
633-3-11	Fiber Optic Connection Hardware, F&I, Splice Enclosure	EA	44	
633-3-12	Fiber Optic Connection Hardware, F&I, Splice Tray	EA	56	
633-3-15	Fiber Optic Connection Hardware, F&I, Preterminated Patch Panel	EA	44	
635-2-12	Pull & Splice Box, F&I, 24"X36" Cover Size	EA	24	
635-2-13	Pull & Splice Box, F&I, 30" X 60" Rectangular or 36" Round Cover Size	EA	44	
635-3-12	Junction Box, F&I, Mounted	EA	10	
639-1-122	Electrical Power Service, F&I, Underground	EA	44	
639-3-11	Electrical Service Disconnect, F&I, Pole Mount	EA	44	
641-2-12	Prestressed Concrete Pole, F&I, Type P-II Service Pole	EA	44	
670-5-112	Traffic Controller Assembly, F&I, NEMA, 2 Preemption Plan	AS	44	
682-1-11	ITS CCTV Camera, F&I, Dome Enclosure - Pressurized	EA	22	
684-1-1	Managed Field Ethernet Switch, F&I	EA	44	
101-1	Mobilization	LS	\$ 128,061.19	
102-1	Maintenance of Traffic	LS	\$ 128,061.19	
677-1-11	Equipment Shelter - Master Hub	EA	\$ 25,000.00	
999-25	Initial Contingency Amount		\$ 284,234.62	

Unit Price:	Total:
\$ 5.33	\$ 111,363.24
\$ 11.60	\$ 484,733.07
\$ 16.51	\$ 113,275.11
\$ 3.15	\$ 54,378.45
\$ 2.81	\$ 204,233.61
\$ 49.53	\$ 15,849.60
\$ 916.75	\$ 40,337.00
\$ 99.05	\$ 5,546.80
\$ 238.82	\$ 10,508.08
\$ 858.43	\$ 20,602.32
\$ 1,478.04	\$ 65,033.76
\$ 842.56	\$ 8,425.60
\$ 1,210.61	\$ 53,266.84
\$ 896.74	\$ 39,456.56
\$ 737.36	\$ 32,443.84
\$ 22,500.00	\$ 990,000.00
\$ 9,450.00	\$ 207,900.00
\$ 2,360.68	\$ 103,869.92

Ring Total: \$ 3,126,580.80

- 37 Business US-98/SR-30/Garden St at SR-292/Barrancas Ave
- **38** Business US-98/SR-30/Garden St at A St
- **39** Business US-98/SR-30/Garden St at Spring St
- **40** Business US-98/SR-30/Garden St at Baylen St
- 41 Business US-98/SR-30/Garden St at Palafox St
- 42 Business US-98/SR-30/Garden St at Jefferson St 43 Business US-98/SR-30/Garden St at Taragona St
- **44** SR-295/SR-727/SR-752/Texar Dr at CR-443/E St









25 SR-727/Fairfield Dr at 61st Ave

26 US-90/SR-10A/Mobile Hwy at CR-341/Marlane Dr

27 US-90/SR-10A/Mobile Hwy at Massachusetts Ave

31 US-90/SR-10A/Mobile Hwy at SR-727/Fairfield Dr

32 SR-298/Lillian Hwy at SR-295/New Warrington Rd

28 US-90/SR-10A/Mobile Hwy at Edison Dr

33 SR-727/Fairfield Dr at South Dakota St

29 US-90/SR-10A/Mobile Hwy at Cherokee Trl





ESCAMBIA/SANTA ROSA COUNTY REGIONAL ATMS MASTERPLAN QUANITITES - Per Network Ring

PREPARED BY ATKINS

November 23, 2015 Version 3.0

Ring No. 5/6

Pay Item Number:

630-2-11

630-2-12

630-2-15

633-1-114

633-1-124

633-2-31

633-3-11

633-3-12

633-3-15

635-2-12

635-2-13

635-3-12

639-3-11

641-2-12

670-5-112

676-2-121

682-1-11

684-1-1

684-6-1

101-1

102-1 677-1-11

999-25

639-1-122

In	to	rca	cti	an	
,,,,	LEI	rse	LLI	u	э.

Government St at Baylen S	_
Government Stat Baylen S	

- 2 Main St at Spring St
- **3** Government St at Spring St
- 4 Main St at E St

Description:

- **5** SR-292/Barrancas Ave at Main St
- 6 SR-292/Barrancas Ave at Pace Blvd
- 7 SR-292/Barrancas Ave at Live Oak Ave/Old Corry Field Rd
- 8 SR-292/Barancas Ave at 2nd St
- **9** SR-292/Barrancas Ave at SR-295/Navy Blvd
- **10** SR-295/Navy Blvd at Sunset Ave

Conduit, F&I, Open Trench

Conduit, F&I, Bridge Mount

Junction Box, F&I, Mounted

Conduit, F&I, Directional Bore

- 11 SR-295/Navy Blvd at Winthrop Ave
- 12 SR-295/Navy Blvd at Walmart Super Center Entrance

Fiber Optic Cable, F&I, Overhead, 144 Fibers

Fiber Optic Connection, Install, Splice

Pull & Splice Box, F&I, 24"X36" Cover Size

Electrical Power Service, F&I, Underground

Managed Field Ethernet Switch, F&I

Equipment Shelter - Master Hub

Mobilization

Maintenance of Traffic

Contingency Amount Initial

Electrical Service Disconnect, F&I, Pole Mount

Prestressed Concrete Pole, F&I, Type P-II Service Pole

ITS CCTV Camera, F&I, Dome Enclosure - Pressurized

Traffic Controller Assembly, F&I, NEMA, 2 Preemption Plan

Wireless Communication Device, F&I, Ethernet Access Point

Fiber Optic Cable, F&I, Underground, 144 Fibers

Fiber Optic Connection Hardware, F&I, Splice Tray

Fiber Optic Connection Hardware, F&I, Splice Enclosure

Fiber Optic Connection Hardware, F&I, Preterminated Patch Panel

Pull & Splice Box, F&I, 30" X 60" Rectangular or 36" Round Cover Size

ITS Cabinet, F&I, pole mount, 336, 24" W X 36" H X 20" D, w/ sunshields

13	SR-295/Navy Blvd at US-98
14	SR-295/Navy Blvd/New Wa

- 16
- 18
- 19
- 20
- 21
- 22

LF

LF

LF

EΑ

LS

\$

Quantity:

20538

41077

35456

78425

300

39

51

39

31

39

39

39

39

44

22

45

131,121.55

131,121.55

25,000.00

\$ 290,967.40

6849

24 SR-727/Fairfield Dr at Patricia Dr

4	SR-295/Navy Blvd/New Warrington Rd at DeWitt Dr
5	SR-295/New Warrington Rd at SR-294/Chief Way
6	SR-295/New Warrington Rd at SR-298/Jackson St
7	CR-298A/Jackson St at CR-295A/Old Corry Field Rd
8	SR-298/Lillian Hwy at SR-173/Blue Angel Pkwy
9	SR-298/Lillian Hwy at SR-727/Fairfield Dr
0	SR-298/Lillian Hwy at 69th Ave
1	SR-298/Lillian Hwy at 65th Ave
2	SR-298/Lillian Hwy at 57th Ave
3	SR-727/Fairfield Dr at Crow Rd/Jackson St

Note:

34	SR-727/Fairfie	ld Dr/S	R-295/Ne	w Warrington	Rd at Ruby Ave
35	SR-295/Fairfie	ld Dr at	Hollywo	od Ave	
36	SR-295/Fairfie	ld Dr at	CR-453/	W St	
	Unit Price	e:		Total:	
	\$	5.33	\$	109,4	69.32

30 US-90/SR-10A/Mobile Hwy at SR-295/New Warrington Rd

	Unit Price:		Total:
\$	5.33	\$	109,469.32
\$	11.60	\$	476,489.33
\$ \$ \$ \$ \$ \$ \$ \$ \$ \$ \$ \$ \$ \$ \$ \$ \$ \$ \$	16.51	\$	113,076.99
\$	3.15	\$	111,686.40
\$	2.81	\$	220,374.25
\$	49.53	\$	14,859.00
\$	916.75	\$	35,753.25
\$	99.05	\$	5,051.55
\$	238.82	\$ \$	9,313.98
\$	858.43	\$	26,611.33
\$	1,478.04	\$	57,643.56
\$	842.56	\$	2,527.68
\$	1,210.61	\$	47,213.79
\$	896.74	\$	34,972.86
\$	737.36	\$	28,757.04
	22,500.00	\$	990,000.00
\$ \$ \$	4,500.00	\$	4,500.00
\$	9,450.00	\$	207,900.00
\$	2,360.68	\$	106,230.60
\$	5,000.00	\$	20,000.00
		\$	3,200,641.43

Ring Total:

- **37** SR-295/Fairfield Dr at SR-292/Pace Blvd
- **38** SR-292/Pace Blvd at Herman St
- **39** SR-295/Fairfield Dr at L St
- **40** SR-292/Barrancas Ave at Government St
- **41** Main St at A St

Existing Under Phase I (not replaced):

1 SR-295/Fairfield Dr at Texar St

Wireless Intersections:

- 1 CR-173/Blue Angel Parkway at Muldoon Rd
- **2** Jackson St at 57th Ave
- **3** Jackson St at 65th Ave



Intersections:











ESCAMBIA/SANTA ROSA COUNTY REGIONAL ATMS MASTERPLAN QUANITITES - Per Network Ring

PREPARED BY ATKINS

November 23, 2015 Version 3.0

Ring No. 7/8

1	Fairfield Dr at 12th Ave
2	12th Ave at Summit Blvd
3	12th Ave at SR-750/Airport Blvd
4	12th Ave at College Blvd
5	Tippin Ave at Langley Ave

- 6 Langley Ave at SR-289/9th Ave
- 7 Langley Ave at Spanish Trail Rd
- 8 US-90/SR-10A/Scenic Hwy at Langley Ave
- **9** US-90/SR-10A/Scenic Hwy at SR-742/Creighton Rd
- 10 US-90/SR-10A/Scenic Hwy at I-10 EB11 US-90/SR-10A/Scenic Hwy at I-10 WB
- 12 US-90/SR-10A/Scenic Hwy at Lora Point Rd/GE Plant

13	US-90/SR-10A/Scenic Hw	y at SR-290/Olive Rd

- **14** SR-290/Olive Rd at SR-289/9th Ave
- 15 SR-289/9th Ave at Cordova Mall Entrance
- **16** SR-289/9th Ave at SR-750/Airport Blvd
- 17 SR-289/9th Ave at College Blvd
- 17 SK-269/9til Ave at College bivu
- **18** SR-289/9th Ave at Underwood Blvd
- **19** SR-289/9th Ave at Tippin Ave
- 20 SR-289/9th Ave at SR-742/Creighton Rd
- 21 SR-289/9th Ave at Keating Rd/Dunmire St
- 22 SR-289/9th Ave at Beau Terra Ln
- 23 SR-742/Creighton Rd at Tippin Ave
- 24 SR-742/Creighton Rd at Walmart Super Center Entrance

25	SR-742/Creighton Rd at Keating Rd

- 26 SR-742/Creighton Rd at Spanish Trail Rd
- 27 SR-750/Airport Blvd at Cobble View Dr
- 28 SR-750/Airport Blvd at Lowe's Entrance
- 29 SR-750/Airport Blvd at College Pkwy
- **30** SR-750/Airport Blvd at Cordova Commons Entrance
- **31** SR-296/Bayou Blvd at Sacred Heart Hospital Entrance

Wireless Intersections:

- 1 Summit Blvd at Spanish Trl
- 2 US-90/SR-10A/Scenic Hwy at Summit Blvd

5 . # # # #			.	Mark.	44.40.04		
Pay Item Number:	Description:	Unit:	Quantity:	Note:	Unit Price:		Total:
630-2-11	Conduit, F&I, Open Trench	LF	25217		\$ 5.33		134,407.68
630-2-12	Conduit, F&I, Directional Bore	LF	37826		\$ 11.60	•	438,779.28
630-2-15	Conduit, F&I, Bridge Mount	LF	1800		\$ 16.51	\$	29,718.00
633-1-114	Fiber Optic Cable, F&I, Overhead, 144 Fibers	LF	5637		\$ 3.15	\$	17,756.55
633-1-124	Fiber Optic Cable, F&I, Underground, 144 Fibers	LF	70293		\$ 2.81	\$	197,523.33
633-2-31	Fiber Optic Connection, Install, Splice	EA	272		\$ 49.53	\$	13,472.16
633-3-11	Fiber Optic Connection Hardware, F&I, Splice Enclosure	EA	31		\$ 916.75	\$	28,419.25
633-3-12	Fiber Optic Connection Hardware, F&I, Splice Tray	EA	44		\$ 99.05	\$	4,358.20
633-3-15	Fiber Optic Connection Hardware, F&I, Preterminated Patch Panel	EA	31		\$ 238.82	\$	7,403.42
635-2-12	Pull & Splice Box, F&I, 24"X36" Cover Size	EA	21		\$ 858.43	\$	18,027.03
635-2-13	Pull & Splice Box, F&I, 30" X 60" Rectangular or 36" Round Cover Size	EA	31		\$ 1,478.04	\$	45,819.24
635-3-12	Junction Box, F&I, Mounted	EA	4		\$ 842.56	\$	3,370.24
639-1-122	Electrical Power Service, F&I, Underground	EA	31		\$ 1,210.61	\$	37,528.91
639-3-11	Electrical Service Disconnect, F&I, Pole Mount	EA	31		\$ 896.74	\$	27,798.94
641-2-12	Prestressed Concrete Pole, F&I, Type P-II Service Pole	EA	31		\$ 737.36	\$	22,858.16
670-5-112	Traffic Controller Assembly, F&I, NEMA, 2 Preemption Plan	AS	33		\$ 22,500.00	\$	742,500.00
676-2-121	ITS Cabinet, F&I, pole mount, 336, 24" W X 36" H X 20" D, w/ sunshields	EA	2		\$ 4,500.00	\$	9,000.00
682-1-11	ITS CCTV Camera, F&I, Dome Enclosure - Pressurized	EA	16		\$ 9,450.00	\$	151,200.00
684-1-1	Managed Field Ethernet Switch, F&I	EA	33		\$ 2,360.68	\$	77,902.44
684-6-1	Wireless Communication Device, F&I, Ethernet Access Point	EA	4		\$ 5,000.00		20,000.00
					,		•
101-1	Mobilization	LS	\$ 101,392.14				
102-1	Maintenance of Traffic	LS	\$ 101,392.14				
999-25	Contingency Amount Initial		\$ 223,062.71				
				Ring Total:		\$	2,453,689.82

Existing Under Phase I (not replaced):

- 1 US-29/SR-95/Palafox St at SR-295/Fairfield
- **2** SR-295/Fairfield Dr at I-110
- **3** SR-295/Fairfield Dr at SR-291/Davis Hwy
- **4** SR-291/Davis Hwy at I-110
- **5** SR-295/Fairfield Dr at SR-289/9th Ave
- 6 SR-296/Brent Ln at Pensacola Christian College
- **7** SR-296/Brent Ln at Rawson Ln
- 8 SR-296/Brent Ln at I-110 SB
- 9 SR-296/Brent Ln at I-110 NB
- 10 SR-296/Brent Ln at SR-291/Davis Hwy
- 11 SR-289/9th Ave at SR-296/Bayou Blvd
- 12 SR-296/Bayou Blvd at Mall Entrance Rd
- 13 SR-296/Bayou Blvd at 12th Ave













PREPARED BY ATKINS

November 23, 2015 Version 3.0

Ring No. 9/10

Intersections:

- 1 US-29/SR-95/Pensacola Blvd at SR-750/Airport Blvd
- 2 US-29/SR-95/Pensacola Blvd at Industrial Blvd
- **3** US-29/SR-95/Pensacola Blvd at Marcus Pointe/Stumpfield Rd
- 4 US-29/SR-95/Pensacola Blvd at CR-453/W St
- 5 US-29/SR-95/Pensacola Blvd at Pinestead Rd
- 6 US-29/SR-95/Pensacola Blvd at Burgess Rd
- 7 US-29/SR-95/Pensacola Blvd at Diamond Dairy Rd
- 8 Massachusetts Ave at CR-453/W St
- 9 CR-453/W St at SR-296/Beverly Pkwy
- 10 CR-453/W St at SR-750/Airport Blvd
- 11 CR-453/W St at Marcus Pointe Blvd
- 12 SR-296/Beverly Pkwy at Clifton Ave

13	SR-296/Michigan	Ave at	Gulf Manor Rd

- 14 SR-296/Michigan Ave at Chicago Ave
- 15 SR-296/Michigan Ave/Saufley Field Rd at US-90/SR-10A/Mobile Hwy
- **16** Saufley Field Rd at Muldoon Rd
- 17 Saufley Field Rd at CR-173/Blue Angel Pkwy
- **18** US-90/SR-10A/Mobile Hwy at Bellview Ave
- **19** US-90/SR-10A/Mobile Hwy at CR-173/Blue Angel Pkwy
- 20 Marcus Pointe Blvd at Enterprise Dr
- 21 CR-297/Pine Forest Rd at CR-173/Blue Angel Pkwy
- 22 Longleaf Dr at Community Dr
- 23 CR-297/Pine Forest Rd at Fire Department
- 24 CR-297/Pine Forest Rd at Wild Lake Blvd

25	CR-297/Pine Forest Rd at I-10 EB

- 26 CR-297/Pine Forest Rd at I-10 WB
- 27 CR-297/Pine Forest Rd at Nine Mile Rd

Pay Item Number:	Description:	Unit:	(Quantity:	Note:	Unit Price:	Total:
630-2-11	Conduit, F&I, Open Trench	LF		25605		\$ 5.33	\$ 136,471.99
630-2-12	Conduit, F&I, Directional Bore	LF		25605		\$ 11.60	\$ 297,018.00
633-1-114	Fiber Optic Cable, F&I, Overhead, 144 Fibers	LF		18376		\$ 3.15	\$ 57,884.40
633-1-124	Fiber Optic Cable, F&I, Underground, 144 Fibers	LF		65279.5		\$ 2.81	\$ 183,435.40
633-2-31	Fiber Optic Connection, Install, Splice	EA		396		\$ 49.53	\$ 19,613.88
633-3-11	Fiber Optic Connection Hardware, F&I, Splice Enclosure	EA		27		\$ 916.75	\$ 24,752.25
633-3-12	Fiber Optic Connection Hardware, F&I, Splice Tray	EA		51		\$ 99.05	\$ 5,051.55
633-3-15	Fiber Optic Connection Hardware, F&I, Preterminated Patch Panel	EA		28		\$ 238.82	\$ 6,686.96
635-2-12	Pull & Splice Box, F&I, 24"X36" Cover Size	EA		38		\$ 858.43	\$ 32,620.34
635-2-13	Pull & Splice Box, F&I, 30" X 60" Rectangular or 36" Round Cover Size	EA		27		\$ 1,478.04	\$ 39,907.08
639-1-122	Electrical Power Service, F&I, Underground	EA		27		\$ 1,210.61	\$ 32,686.47
639-3-11	Electrical Service Disconnect, F&I, Pole Mount	EA		27		\$ 896.74	\$ 24,211.98
641-2-12	Prestressed Concrete Pole, F&I, Type P-II Service Pole	EA		27		\$ 737.36	\$ 19,908.72
670-5-112	Traffic Controller Assembly, F&I, NEMA, 2 Preemption Plan	AS		27		\$ 22,500.00	\$ 607,500.00
682-1-11	ITS CCTV Camera, F&I, Dome Enclosure - Pressurized	EA		14		\$ 9,450.00	\$ 132,300.00
684-1-1	Managed Field Ethernet Switch, F&I	EA		27		\$ 2,360.68	\$ 63,738.36
101-1	Mobilization	LS	\$	84,189.37			
102-1	Maintenance of Traffic	LS	\$	84,189.37			
677-1-11	Equpiment Shelter - Master Hub (x2)	EA	\$	50,000.00			
999-25	Contingency Amount Initial		\$	190,216.61			
					Ring Total:		\$ 2,092,382.72

Existing Under Phase I (not replaced):

- 1 US-29/SR-95/Palafox St at SR-292/Pace Blvd/Massachusetts Ave
- 2 US-29/SR-95/Palafox St at SR-296/Brent Ln

Included within Ongoing Projects (not replaced):

- 1 US-29/SR-95/Pensacola Blvd at Broad St
- 2 US-29/SR-95/Pensacola Blvd at Detroit Blvd
- 3 US-29/SR-95/Pensacola Blvd at Hood Dr
- US-29/SR-95/Pensacola Blvd at US-90A/SR-10/9 Mile Rd EB
 US-29/SR-95/Pensacola Blvd at US-90A/SR-10/9 Mile Rd WB (MH**)
- 6 US-90/SR-10A/Mobile Hwy at CR-297/Pine Forest Rd
- 7 CR-297/Pine Forest Rd at CR-297A
- 8 Nine Mile Rd at Fowler Ave
- 9 US-90A/Nine Mile Rd at Beulah Rd
- 10 US-90A/Nine Mile Rd at Heritage Oaks Blvd
- 11 US-90A/Nine Mile Rd at I-10 WB



Intersections:







25 CR-95A/Palafox St at Ensley St

27 US-90A/SR-10/9 Mile Rd at CR-95A/Palafox St

29 US-90A/SR-10/9 Mile Rd at CR-292/Chemstrand Rd30 US-90A/SR-10/9 Mile Rd at Humming Bird Blvd

35 US-90A/SR-10/N Davis Hwy at Campus Dr/Rockwood Rd

36 US-90A/SR-10/N Davis Hwy at US-90/SR-10A/Scenic Hwy

28 US-90A/SR-10/9 Mile Rd at Holsberry Rd

31 US-90A/SR-10/9 Mile Rd at Guidy Ln

32 US-90A/SR-10/9 Mile Rd at Plainfield Ave

33 US-90A/SR-10/9 Mile Rd at University Pkwy34 US-90/SR-10/9 Mile Rd at CR-498/Copter Rd

26 CR-95A/Palafox St aHood Dr





ESCAMBIA/SANTA ROSA COUNTY REGIONAL ATMS MASTERPLAN QUANITITES - Per Network Ring

PREPARED BY ATKINS

November 23, 2015 Version 3.0

Ring No. 11/12

1	SR-291/Davis Hwy at Langley Ave
-	
2	SR-291/Davis Hwy at Burgess Rd
3	SR-291/Davis Hwy at SR-742/Creighton Rd
4	SR-291/Davis Hwy at Bloodworth Ln
5	SR-291/Davis Hwy at I-10 EB
6	SR-291/Davis Hwy at I-10 WB
7	SR-291/Davis Hwy at Northcross Ln
8	SR-291/Davis Hwy at SR-290/Olive Rd
9	SR-291/Davis Hwy at University Pkwy
10	SR-291/Davis Hwy at Klinger St
11	SR-291/Davis Hwy at Johnson Ave
12	SR-291/Davis Hwy at Copter Ave

Pay Item Number:	Description:	Unit:	Quantity:	Note:
630-2-11	Conduit, F&I, Open Trench	LF	30166	
630-2-12	Conduit, F&I, Directional Bore	LF	30166	
630-2-15	Conduit, F&I, Bridge Mount	LF	2358	
633-1-114	Fiber Optic Cable, F&I, Overhead, 144 Fibers	LF	4890	
633-1-124	Fiber Optic Cable, F&I, Underground, 144 Fibers	LF	93075	
633-2-31	Fiber Optic Connection, Install, Splice	EA	608	
633-3-11	Fiber Optic Connection Hardware, F&I, Splice Enclosure	EA	44	
633-3-12	Fiber Optic Connection Hardware, F&I, Splice Tray	EA	80	
633-3-15	Fiber Optic Connection Hardware, F&I, Preterminated Patch Panel	EA	44	
635-2-12	Pull & Splice Box, F&I, 24"X36" Cover Size	EA	20	
635-2-13	Pull & Splice Box, F&I, 30" X 60" Rectangular or 36" Round Cover Size	EA	44	
635-3-12	Junction Box, F&I, Mounted	EA	6	
639-1-122	Electrical Power Service, F&I, Underground	EA	44	
639-3-11	Electrical Service Disconnect, F&I, Pole Mount	EA	44	
641-2-12	Prestressed Concrete Pole, F&I, Type P-II Service Pole	EA	44	
670-5-112	Traffic Controller Assembly, F&I, NEMA, 2 Preemption Plan	AS	44	
682-1-11	ITS CCTV Camera, F&I, Dome Enclosure - Pressurized	EA	22	
684-1-1	Managed Field Ethernet Switch, F&I	EA	44	
684-6-1	Wireless Communication Device, F&I, Ethernet Access Point	EA	1	
101-1	Mobilization	LS	\$ 121,733.17	
102-1	Maintenance of Traffic	LS	\$ 121,733.17	
999-25	Contingency Amount Initial		\$ 267,812.98	

	· •
14	SR-750/Airport Blvd at I-110 SB
15	SR-750/Airport Blvd at I-110 NB
16	SR-742/Creighton Rd at Hillburn Rd
17	SR-742/Creighton Rd at Plantation Rd
18	SR-290/Olive Rd at Cody Ln
19	SR-290/Olive Rd at Whitmire Rd
20	CR-95A/Palafox St at SR-750/Airport Blvd
21	CR-95A/Palafox St at Hancock Ln
22	CR-95A/Palafox St at SR-742/Burgess Rd
23	CR-95A/Palafox St at SR-290/Olive Rd
24	CR-95A/Palafox St at Johnson Ave

13 SR-750/Airport Blvd at Hancock Ln

Unit Price:	Total:
\$ 5.33	\$ 160,784.78
\$ 11.60	\$ 349,925.60
\$ 16.51	\$ 38,930.58
\$ 3.15	\$ 15,403.50
\$ 2.81	\$ 261,540.75
\$ 49.53	\$ 30,114.24
\$ 916.75	\$ 40,337.00
\$ 99.05	\$ 7,924.00
\$ 238.82	\$ 10,508.08
\$ 858.43	\$ 17,168.60
\$ 1,478.04	\$ 65,033.76
\$ 842.56	\$ 5,055.36
\$ 1,210.61	\$ 53,266.84
\$ 896.74	\$ 39,456.56
\$ 737.36	\$ 32,443.84
\$ 22,500.00	\$ 990,000.00
\$ 9,450.00	\$ 207,900.00
\$ 2,360.68	\$ 103,869.92

5,000.00 \$

5,000.00

Ring Total: \$ 2,945,942.73

- **37** University Pkwy at Johnson Ave
- **38** University Pkwy at University Town Center
- **39** University Pkwy at Hillview St
- **40** University Pkwy at Campus Dr
- 41 Campus Dr at Campus Ln (1)
- 42 Campus Dr at Campus Ln (2)
- 43 SR-291/Davis Hwy at SR-750/Airport Blvd
- 44 US-90A/Nine Mile Rd at Jernigan Rd/Sunnehanna Blvd













PREPARED BY ATKINS

November 23, 2015 Version 3.0

Ring No. 13/14

Intersections:

- 1 US-98/SR-30 at SR-727/Fairfield Dr
- 2 US-98/SR-30 at 72nd Ave
- **3** US-98/SR-30 at 61st Ave
- 4 US-98/SR-30 at Naval Hospital Pensacola
- **5** US-98/SR-30 at Veterans Way
- 6 US-98/SR-30 at Navy Exchange Rd

Wireless Intersections:

- 1 CR-173/Bauer Rd at SW Escambia Co. Sports Complex
- 2 CR-297/Dogtrack Rd at CR-173/Blue Angel Parkway
- 3 CR-173/Blue Angel Parkway at SR-292A/Gulf Beach Hwy
- 4 SR-292/Sorrento Rd at CR-292A/Gulf Beach Hwy
- 5 US-98/SR-30 at SR-173/Blue Angel Pkwy
- 6 US-98/SR-30 at SR-298/Lillian Hwy/CR-297/Dog Track Rd
- **7** US-98/SR-30/Lillian Hwy at CR-173/Bauer Rd
- 8 SR-292/Gulf Beach Hwy at SR-727/Fairfield Dr
- 9 SR-292/Sorrento Rd at SR-292A/Gulf Beach Hwy
- **10** SR-292/Sorrento Rd at SR-173/Blue Angel Pkwy
- 11 SR-292/Sorrento Rd at CR-173/Bauer Rd

Pay Item Number:	Description:	Unit:	Quantity	<i>ı:</i> ^	Note:	Unit Price:	Total:
630-2-11	Conduit, F&I, Open Trench	LF		8261		\$ 5.33	\$ 44,028.47
630-2-12	Conduit, F&I, Directional Bore	LF		8261		\$ 11.60	\$ 95,821.80
633-1-124	Fiber Optic Cable, F&I, Underground, 144 Fibers	LF	1	7921		\$ 2.81	\$ 50,358.01
633-2-31	Fiber Optic Connection, Install, Splice	EA		168		\$ 49.53	\$ 8,321.04
633-3-11	Fiber Optic Connection Hardware, F&I, Splice Enclosure	EA		6		\$ 916.75	\$ 5,500.50
633-3-12	Fiber Optic Connection Hardware, F&I, Splice Tray	EA		18		\$ 99.05	\$ 1,782.90
633-3-15	Fiber Optic Connection Hardware, F&I, Preterminated Patch Panel	EA		6		\$ 238.82	\$ 1,432.92
635-2-12	Pull & Splice Box, F&I, 24"X36" Cover Size	EA		4		\$ 858.43	\$ 3,433.72
635-2-13	Pull & Splice Box, F&I, 30" X 60" Rectangular or 36" Round Cover Size	EA		6		\$ 1,478.04	\$ 8,868.24
639-1-122	Electrical Power Service, F&I, Underground	EA		17		\$ 1,210.61	\$ 20,580.37
639-3-11	Electrical Service Disconnect, F&I, Pole Mount	EA		17		\$ 896.74	\$ 15,244.58
641-2-12	Prestressed Concrete Pole, F&I, Type P-II Service Pole	EA		17		\$ 737.36	\$ 12,535.12
670-5-112	Traffic Controller Assembly, F&I, NEMA, 2 Preemption Plan	AS		17		\$ 22,500.00	\$ 382,500.00
676-2-121	ITS Cabinet, F&I, pole mount, 336, 24" W X 36" H X 20" D, w/ sunshields	EA		1		\$ 4,500.00	\$ 4,500.00
682-1-11	ITS CCTV Camera, F&I, Dome Enclosure - Pressurized	EA		8		\$ 9,450.00	\$ 75,600.00
684-1-1	Managed Field Ethernet Switch, F&I	EA		18		\$ 2,360.68	\$ 42,492.24
684-6-1	Wireless Communication Device, F&I, Ethernet Access Point	EA		17		\$ 5,000.00	\$ 85,000.00
101-1	Mobilization	LS	\$ 42,90	0.00			
102-1	Maintenance of Traffic	LS	\$ 42,90	0.00			
999-25	Initial Contingency Amount		\$ 94,37	9.99			
				R	Ring Total:		\$ 1,038,179.89













PREPARED BY ATKINS

November 23, 2015 Version 3.0

Ring No. 15/16

Interse	ctions
---------	--------

- 1 US-29/SR-95/Pensacola Blvd at 10 Mile Rd
- 2 US-29/SR-95/Pensacola Blvd at Roberts Rd
- 3 US-29/SR-95/Pensacola Blvd at CR-186/Kingsfield Rd
- 4 US-29/SR-95/Pensacola Blvd at Tate School Rd
- 5 US-29/SR-95/Pensacola Blvd at CR-749/Old Chemstrand Rd
- **6** US-29/SR-95/Pensacola Blvd at Tree St/International Paper
- 7 US-29/SR-95/Pensacola Blvd at CR-184/Muscogee Rd
- 8 US-29/SR-95/Pensacola Blvd at CR-95A/Morris Ave
- 9 Ten Mile Rd at CR-95A/Palafox St
- 10 Ten Mile Rd at Ashton Brosnaham Dr
- 11 Ten Mile Rd at CR-749/Chemstrand Rd
- 12 CR-186/Kingsfield Rd at CR-95A/Palafox St

Wireless Intersections:

1 CR-186/Kingsfield Rd at CR-749/Chemstrand Rd

Pay Item Number:	Description:	Unit:	Quantity:	Note:	Unit Price:	Total	! :
630-2-11	Conduit, F&I, Open Trench	LF	14380		\$ 5.33	\$	76,642.74
630-2-12	Conduit, F&I, Directional Bore	LF	14380		\$ 11.60	\$	166,802.20
633-1-124	Fiber Optic Cable, F&I, Underground, 144 Fibers	LF	31859		\$ 2.81	\$	89,523.79
633-2-31	Fiber Optic Connection, Install, Splice	EA	340		\$ 49.53	\$	16,840.20
633-3-11	Fiber Optic Connection Hardware, F&I, Splice Enclosure	EA	13		\$ 916.75	\$	11,917.75
633-3-12	Fiber Optic Connection Hardware, F&I, Splice Tray	EA	37		\$ 99.05	\$	3,664.85
633-3-15	Fiber Optic Connection Hardware, F&I, Preterminated Patch Panel	EA	13		\$ 238.82	\$	3,104.66
635-2-12	Pull & Splice Box, F&I, 24"X36" Cover Size	EA	10		\$ 858.43	\$	8,584.30
635-2-13	Pull & Splice Box, F&I, 30" X 60" Rectangular or 36" Round Cover Size	EA	13		\$ 1,478.04	\$	19,214.52
639-1-122	Electrical Power Service, F&I, Underground	EA	13		\$ 1,210.61	\$	15,737.93
639-3-11	Electrical Service Disconnect, F&I, Pole Mount	EA	13		\$ 896.74	\$	11,657.62
641-2-12	Prestressed Concrete Pole, F&I, Type P-II Service Pole	EA	13		\$ 737.36	\$	9,585.68
670-5-112	Traffic Controller Assembly, F&I, NEMA, 2 Preemption Plan	AS	14		\$ 22,500.00	\$	315,000.00
676-2-121	ITS Cabinet, F&I, pole mount, 336, 24" W X 36" H X 20" D, w/ sunshields	EA	6		\$ 4,500.00	\$	27,000.00
682-1-11	ITS CCTV Camera, F&I, Dome Enclosure - Pressurized	EA	7		\$ 9,450.00	\$	66,150.00
684-1-1	Managed Field Ethernet Switch, F&I	EA	20		\$ 2,360.68	\$	47,213.60
684-6-1	Wireless Communication Device, F&I, Ethernet Access Point	EA	3		\$ 5,000.00	\$	15,000.00
101-1	Mobilization	LS	\$ 45,181.99				
102-1	Maintenance of Traffic	LS	\$ 90,363.98				
677-1-11	Equipment Shelter - Master Hub	EA	\$ 25,000.00				
999-25	Contingency Amount Initial		\$ 106,418.58				
				Ring Total:		\$ 1	,170,604.39

13 US-29/SR-95/Pensacola Blvd at 9 & Half Mile Rd













PREPARED BY ATKINS

November 23, 2015 Version 3.0

Ring No. 17/18

- Intersections: 1 US-90/SR-10 at CR-197A/Woodbine Rd
- 2 US-90/SR-10 at CR-197/Chumucka Hwy
- **3** US-90/SR-10 at CR-197B/Spencer Field Rd
- 4 US-90/SR-10 at Spencer Field Rd
- 5 US-90/SR-10 at Watkins Rd
- **6** US-90/SR-10/Caroline St at Spears St
- **7** US-90/SR-10/Caroline St at Cardinal St 8 US-90/SR-10/Caroline St at CR-197A/School Ln
- 9 US-90/SR-10/Caroline St at SR-281/Avalon Blvd (**MH)
- 10 SR-281/Avalon Blvd at Carroll Rd
- 11 SR-281/Avalon Blvd at CR-191A/Mulat Rd/Commerce Rd
- 12 SR-281/Avalon Blvd at CR-281B/Cynamid Rd/Pebble Ridge Dr

Wireless Intersections:

SR-281/Avalon Blvd at I-10 EB

Pay Item Number:	Description:	Unit:	Quantity:	Note:		Unit Price:	Total:
630-2-11	Conduit, F&I, Open Trench	LF	22480		Ç	5.33	\$ 119,818.40
630-2-12	Conduit, F&I, Directional Bore	LF	22480		Ç	11.60	\$ 260,768.00
633-1-124	Fiber Optic Cable, F&I, Underground, 144 Fibers	LF	48210		Ç	2.81	\$ 135,470.10
633-2-31	Fiber Optic Connection, Install, Splice	EA	192		Ş	49.53	\$ 9,509.76
633-3-11	Fiber Optic Connection Hardware, F&I, Splice Enclosure	EA	12		Ş	916.75	\$ 11,001.00
633-3-12	Fiber Optic Connection Hardware, F&I, Splice Tray	EA	24		Ş	99.05	\$ 2,377.20
633-3-15	Fiber Optic Connection Hardware, F&I, Preterminated Patch Panel	EA	12		Ç	238.82	\$ 2,865.84
635-2-12	Pull & Splice Box, F&I, 24"X36" Cover Size	EA	17		Ş	858.43	\$ 14,593.31
635-2-13	Pull & Splice Box, F&I, 30" X 60" Rectangular or 36" Round Cover Size	EA	12		Ş	1,478.04	\$ 17,736.48
639-1-122	Electrical Power Service, F&I, Underground	EA	12		Ş	1,210.61	\$ 14,527.32
639-3-11	Electrical Service Disconnect, F&I, Pole Mount	EA	12		Ç	896.74	\$ 10,760.88
641-2-12	Prestressed Concrete Pole, F&I, Type P-II Service Pole	EA	12		Ş	737.36	\$ 8,848.32
670-5-112	Traffic Controller Assembly, F&I, NEMA, 2 Preemption Plan	AS	13		Ş	22,500.00	\$ 292,500.00
676-2-121	ITS Cabinet, F&I, pole mount, 336, 24" W X 36" H X 20" D, w/ sunshields	EA	1		Ç	4,500.00	\$ 4,500.00
682-1-11	ITS CCTV Camera, F&I, Dome Enclosure - Pressurized	EA	7		Ç	9,450.00	\$ 66,150.00
684-1-1	Managed Field Ethernet Switch, F&I	EA	14		Ç	2,360.68	\$ 33,049.52
684-6-1	Wireless Communication Device, F&I, Ethernet Access Point	EA	2		Ç	5,000.00	\$ 10,000.00
101-1	Mobilization	LS	\$ 50,723.81				
102-1	Maintenance of Traffic	LS	\$ 50,723.81				
677-1-11	Equipment Shelter - Master Hub	EA	\$ 25,000.00				
999-25	Initial Contingency Amount		\$ 114,092.37				
				Ring Total:			\$ 1,255,016.12













PREPARED BY ATKINS

November 23, 2015 Version 3.0

Ring No. 19/20

Intersections:

- 1 US-90/SR-10/Caroline St at Kmart Entrance
- 2 US-90/SR-10/Caroline St at Parkmore Plaza Dr
- **3** US-90/SR-10/Caroline St at Glover Ln
- 4 US-90/SR-10/Caroline St at Santa Rosa County Tax Collector
- 5 US-90/SR-10/Caroline St at SR-89/Dogwood Dr
- **6** US-90/SR-10/Caroline St at SR-87/Stewart St
- **7** US-90/SR-10/Caroline St at CR-191/Canal St
- 8 US-90/SR-10/Caroline St at Elmira St
- **9** US-90/SR-10/Caroline St at Willing St
- 10 US-90/SR-10/Caroline St at SR-89/Ward Basin Rd
- 11 SR-89/Dogwood Dr at Hamilton Bridge Rd
- 12 SR-89/Dogwood Dr at CR-184A/Berryhill Rd

13	SR-89	/Dogwood	Dr at	Park Ave
13	311-03	Dogwood	Di at	I alk Ave

- 14 SR-89/Dogwood Dr at CR-191/Willard Norris Rd/Magnolia St
- **15** SR-89/Dogwood Dr at SR-87/Stewart St
- **16** CR-197/Chumuckla Hwy at CR-197B/Norris Rd
- 17 CR-197B/Norris Rd at Spencer Field Rd
- 18 SR-87/Stewart St at CR-184A/Berryhill Rd
- **19** SR-87/Stewart St at Park Ave
- 20 CR-87A/Alabama St at CR-191/Munson Hwy

Wireless Intersections:

- 1 US-90/SR-10/Caroline St at SR-87
- 2 SR-87/Stewart St at Nichols Lake Rd
- 3 CR-184A/Berryhill Rd at CR-197/Chumuckla Hwy 4 CR-197/Chumuckla Hwy at CR-184/Quinnette
- **5** CR-184A/Berryhill Rd at Spencer Field Rd
- 6 CR-184A/Berryhill Rd at Berryhill Elementary School
- 7 CR-184A/Berryhill Rd at Anderson Ln
- 8 CR-184A/Berryhill Rd at Northrop Rd

Pay Item Number:	Description:	Unit:	Quantity:	Note:	Unit Price:	Total:
630-2-11	Conduit, F&I, Open Trench	LF	28928		\$ 5.33	\$ 154,186.24
630-2-12	Conduit, F&I, Directional Bore	LF	28928		\$ 11.60	\$ 335,564.80
630-2-15	Conduit, F&I, Bridge Mount	LF	2628		\$ 16.51	\$ 43,388.28
633-1-124	Fiber Optic Cable, F&I, Underground, 144 Fibers	LF	63906		\$ 2.81	\$ 179,575.86
633-2-31	Fiber Optic Connection, Install, Splice	EA	392		\$ 49.53	\$ 19,415.76
633-3-11	Fiber Optic Connection Hardware, F&I, Splice Enclosure	EA	26		\$ 916.75	\$ 23,835.50
633-3-12	Fiber Optic Connection Hardware, F&I, Splice Tray	EA	50		\$ 99.05	\$ 4,952.50
633-3-15	Fiber Optic Connection Hardware, F&I, Preterminated Patch Panel	EA	26		\$ 238.82	\$ 6,209.32
635-2-12	Pull & Splice Box, F&I, 24"X36" Cover Size	EA	17		\$ 858.43	\$ 14,593.31
635-2-13	Pull & Splice Box, F&I, 30" X 60" Rectangular or 36" Round Cover Size	EA	26		\$ 1,478.04	\$ 38,429.04
635-3-12	Junction Box, F&I, Mounted	EA	4		\$ 842.56	\$ 3,370.24
639-1-122	Electrical Power Service, F&I, Underground	EA	28		\$ 1,210.61	\$ 33,897.08
639-3-11	Electrical Service Disconnect, F&I, Pole Mount	EA	28		\$ 896.74	\$ 25,108.72
641-2-12	Prestressed Concrete Pole, F&I, Type P-II Service Pole	EA	28		\$ 737.36	\$ 20,646.08
670-5-112	Traffic Controller Assembly, F&I, NEMA, 2 Preemption Plan	AS	28		\$ 22,500.00	\$ 630,000.00
676-2-121	ITS Cabinet, F&I, pole mount, 336, 24" W X 36" H X 20" D, w/ sunshields	EA	4		\$ 4,500.00	\$ 18,000.00
682-1-11	ITS CCTV Camera, F&I, Dome Enclosure - Pressurized	EA	14		\$ 9,450.00	\$ 132,300.00
684-1-1	Managed Field Ethernet Switch, F&I	EA	32		\$ 2,360.68	\$ 75,541.76
684-6-1	Wireless Communication Device, F&I, Ethernet Access Point	EA	12		\$ 5,000.00	\$ 60,000.00
101-1	Mobilization	LS	\$ 90,950.72			
102-1	Maintenance of Traffic	LS	\$ 90,950.72			
999-25	Initial Contingency Amount		\$ 200,091.59			
				Ring Total:		\$ 2,201,007.53













PREPARED BY ATKINS

November 23, 2015 Version 3.0

Ring No. 21/22

Intersections:

- 1 US-98/SR-30/Gulf Breeze Pkwy at Northcliff Dr
- 2 US-98/SR-30/Gulf Breeze Pkwy at Gulf Breeze Elementary
- **3** US-98/SR-30/Gulf Breeze Pkwy at Daniel St
- 4 Daniel St at Shoreline Dr
- **5** US-98/SR-30/Gulf Breeze Pkwy at Baptist Gulf Breeze Hospital
- **6** US-98/SR-30/Gulf Breeze Pkwy at Gondolier Blvd/Kelton Blvd
- 7 US-98/SR-30/Gulf Breeze Pkwy at Whisper Bay Blvd
- 8 US-98/SR-30/Gulf Breeze Pkwy at CR-191A/Oriole Beach Rd
- **9** US-98/SR-30/Gulf Breeze Pkwy at CR-399/College Pkwy
- 10 US-98/SR-30/Gulf Breeze Pkwy at Green Briar Pkwy
- 11 US-98/SR-30/Gulf Breeze Pkwy at SR-281/Garcon Point Rd
- 12 US-98/SR-30/Gulf Breeze Pkwy at Portside Dr

13	US-98/SR-30/Gulf Breeze Pk	wy at Tiger Point Blyd

- 14 US-98/SR-30/Gulf Breeze Pkwy at CR-191C/Nantahala Beach Rd
- **15** US-98/SR-30/Gulf Breeze Pkwy at Edgewood Dr
- **16** US-98/SR-30/Navarre Pkwy at Sunrise Dr
- 17 US-98/SR-30/Navarre Pkwy at Coral St
- 18 US-98/SR-30/Navarre Pkwy at Navarre School Rd
- **19** US-98/SR-30/Navarre Pkwy at Andorra St
- 20 US-98/SR-30/Navarre Pkwy at SR-87
- 21 US-98/SR-30/Navarre Pkwy at CR-399/Navarre Beach Causeway
- 22 US-98/SR-30/Navarre Pkwy at Pullam St
- 23 US-98/SR-30/Navarre Pkwy at Winn-Dixie
- 24 US-98/SR-30/Navarre Pkwy at Panhandle Trl

25	US-98/SR-30/Navarre	Pkwv at	Wal-Mart Supercenter

- **26** US-98/SR-30/Navarre Pkwy at Whisper Pines Blvd
- 27 US-98/SR-30/Navarre Pkwy at Orion Parker Dr
- 28 SR-87/Stewart Rd at Laredo St
- 29 SR-87/Stewart Rd at High School Blvd
- **30** SR-87 at CR-399/E Bay Blvd/Turkey Bluff Rd

Pay Item Number:	Description:	Unit:	Quantity:	Note:	Unit Price:	Total:
630-2-11	Conduit, F&I, Open Trench	LF	65608		\$ 5.33	\$ 349,687.98
630-2-12	Conduit, F&I, Directional Bore	LF	65608		\$ 11.60	\$ 761,047.00
633-1-124	Fiber Optic Cable, F&I, Underground, 144 Fibers	LF	139365		\$ 2.81	\$ 391,615.65
633-2-31	Fiber Optic Connection, Install, Splice	EA	264		\$ 49.53	\$ 13,075.92
633-3-11	Fiber Optic Connection Hardware, F&I, Splice Enclosure	EA	30		\$ 916.75	\$ 27,502.50
633-3-12	Fiber Optic Connection Hardware, F&I, Splice Tray	EA	42		\$ 99.05	\$ 4,160.10
633-3-15	Fiber Optic Connection Hardware, F&I, Preterminated Patch Panel	EA	30		\$ 238.82	\$ 7,164.60
635-2-12	Pull & Splice Box, F&I, 24"X36" Cover Size	EA	43		\$ 858.43	\$ 36,912.49
635-2-13	Pull & Splice Box, F&I, 30" X 60" Rectangular or 36" Round Cover Size	EA	30		\$ 1,478.04	\$ 44,341.20
639-1-122	Electrical Power Service, F&I, Underground	EA	31		\$ 1,210.61	\$ 37,528.91
639-3-11	Electrical Service Disconnect, F&I, Pole Mount	EA	31		\$ 896.74	\$ 27,798.94
641-2-12	Prestressed Concrete Pole, F&I, Type P-II Service Pole	EA	31		\$ 737.36	\$ 22,858.16
670-5-112	Traffic Controller Assembly, F&I, NEMA, 2 Preemption Plan	AS	31		\$ 22,500.00	\$ 697,500.00
676-2-121	ITS Cabinet, F&I, pole mount, 336, 24" W X 36" H X 20" D, w/ sunshields	EA	1		\$ 4,500.00	\$ 4,500.00
682-1-11	ITS CCTV Camera, F&I, Dome Enclosure - Pressurized	EA	15		\$ 9,450.00	\$ 141,750.00
684-1-1	Managed Field Ethernet Switch, F&I	EA	32		\$ 2,360.68	\$ 75,541.76
684-6-1	Wireless Communication Device, F&I, Ethernet Access Point	EA	1		\$ 5,000.00	\$ 5,000.00
101-1	Mobilization	LS	\$ 132,399.26			
102-1	Maintenance of Traffic	LS	\$ 132,399.26			
677-1-11	Equipment Shelter - Master Hub	EA	\$ 25,000.00			
999-25	Initial Contingency Amount		\$ 293,778.37			
			·	Ring Total:		\$ 3,231,562.10

Wireless Intersections:

1 SR-399/Pensacola Beach Blvd at Via De Luna Dr/Fort Pickens Rd













PREPARED BY ATKINS

November 23, 2015 Version 3.0

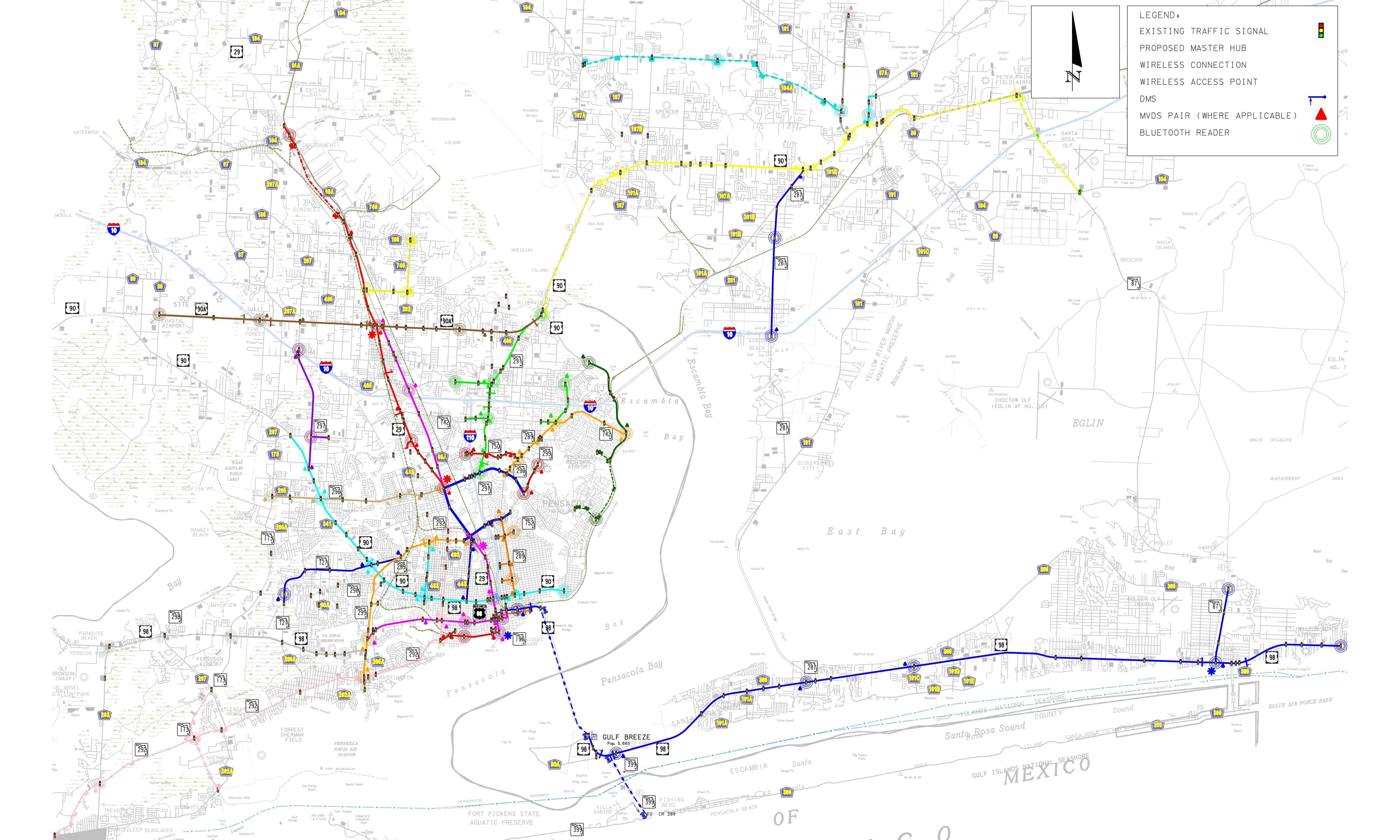
Additional Devices Regionwide

Remote Intersections:

- 1 Bratt Rd at Bryneville Rd
- 2 SR-4 at Commerce St

					Additional Devices Total		\$	376,200.00
333-23			Ş	34,200.00				
999-25	Initial Contingency Amount	LS	ې د	34,200.00				
102-1	Maintenance of Traffic	LS	¢	28,500.00				
101-1	Mobilization	LS	\$	28,500.00				
781-3-111	ITS Road Weather Information System	EA		0		\$ 50,000.00	\$	-
700-10-122	Dynamic Message Support Structure	EA		2		\$ 60,000.00	\$	120,000.00
700-8-135	Arterial Dynamic Message Sign, F&I, with UPS, Full Color, 51-100 SF	EA		2		\$ 65,000.00		130,000.00
676-2-111	ITS Cabinet, Pole Mount, 336	AS		0		\$ 7,600.00		-
660-6-122	Vehicle Detection System - Bluetooth Above Ground Equipment	EA		10		\$ 3,000.00		30,000.00
660-6-121	Vehicle Detection System - Bluetooth Cabinet Equipment	EA		10		\$ 500.00	•	5,000.00
660-3-12	Vehicle Detection System, Microwave, Above Ground Equipment	EA		0		\$ 3,500.00		-
660-3-11	Vehicle Detection System, Microwave, Cabinet Equipment	EA		0		\$ 1,800.00		-
641-2-14	Prestressed Concrete Pole, F&I, Type P-IV	EA		0		\$ 1,061.19		-
639-3-11	Electrical Service Disconnect, F&I, Pole Mount	EA		0		\$ 896.74	•	-
639-1-122	Electrical Power Service, F&I, Underground	EA		0		\$ 1,210.61		-
635-2-13	Pull & Splice Box, F&I, 30" X 60" Rectangular or 36" Round Cover Size	EA		0		\$ 1,478.04		-
633-3-15	Fiber Optic Connection Hardware, F&I, Preterminated Patch Panel	EA		0		\$ 238.82	•	-
633-3-12	Fiber Optic Connection Hardware, F&I, Splice Tray	EA		0		\$ 99.05		-
633-3-11	Fiber Optic Connection Hardware, F&I, Splice Enclosure	EA		0		\$ 916.75	-	-
633-2-31	Fiber Optic Connection, Install, Splice	EA		0		\$ 49.53	•	-
670-5-112	Traffic Controller Assembly, F&I, NEMA, 2 Preemption Plan	AS		0		\$ 22,500.00		-

 Project Total
 \$ 25,099,617.77



Regional Intelligent Transportation Systems Plan 2016 Progress Report on Implementation

Introduction

The Florida-Alabama, Okaloosa-Walton, and Bay County Transportation Planning Organizations worked as partners to complete the Regional Intelligent Transportation Systems (ITS) Plan. The Regional ITS Plan was adopted in September of 2010 by each of the three TPOs. The purpose of this report is to outline how each partner has strived to implement the recommendations outlined in the Regional ITS Plan. The vision outlined in the Regional ITS Plan is a looped system that benefits the region.

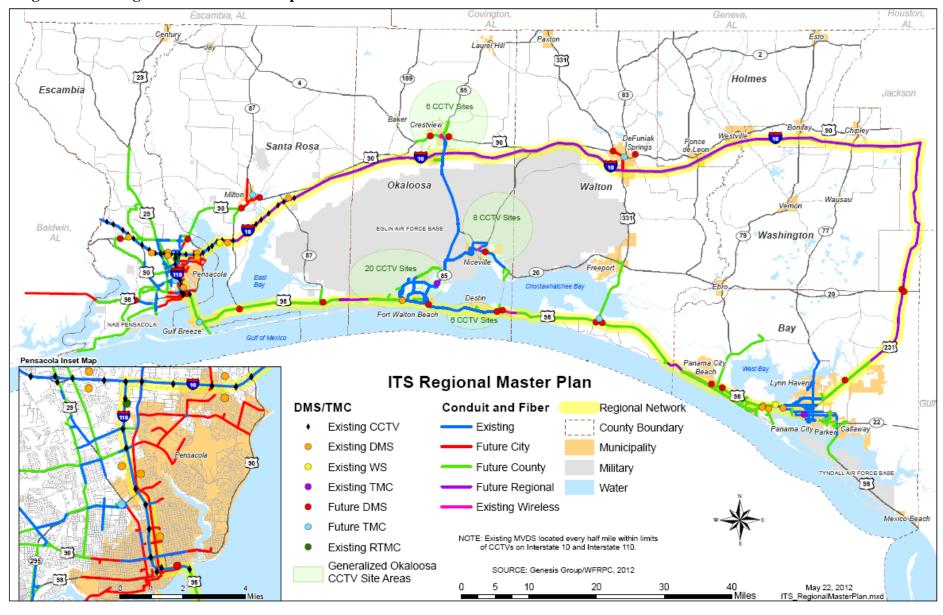
ITS is a program aimed at using computers and communications to make travel smarter, faster, safer, and more convenient. ITS helps reduce the cost of moving goods and services to the marketplace.

The Regional ITS Plan includes a list of ITS system needs for each TPO. Existing ITS networks in each TPO are identified and evaluated in the Regional ITS Plan. Moreover, future needs are evaluated and additional staffing needs for operation and maintenance of future ITS improvements and the implementation of a regional ITS network to benefit all three TPOs is included. The following is a progress report of what each TPO has employed or is planning to employ to implement the recommendations outlined in the Regional ITS Plan.

Regional ITS Network

Sharing transportation information with transportation system users is a key characteristic of ITS applications. As transportation systems become more complex and interconnected, there is a need to share information with others in order to maximize the efficiency of the transportation network. In the Regional ITS Plan, a regional ITS network is recommended to connect all ITS components for all stakeholders in the region. Fiber optic cable is proposed along US 98 throughout the region. A fiber optic ring could be created with the proposed fiber running along US 98 to US 231 in Bay County, north to I-10, west on I-10 to I-110 in Escambia County, and south on I-110 to US 98. Figure 1 illustrates the existing and future needed fiber optic cable for a looped ITS network. A preliminary cost for the additional fiber optic cable is \$3,291,740 (2010 Dollars). Cameras, Dynamic Message Signs (DMS), Microwave Vehicle Detection Systems (MVDS), and a weather station exist along I-10 and I-110 to help with incident detection and motorist information.

Figure 1- ITS Regional Master Plan Map



Florida-Alabama TPO

On September 8, 2010, through Resolution FL-AL 10-37, the Florida-Alabama TPO approved the Regional ITS Plan which includes the Florida-Alabama TPO, Okaloosa-Walton TPO, and Bay County TPO regions. The Florida-Alabama TPO has ranked the Escambia-Santa Rosa Regional ITS Project as number one (1) priority in the Transportation Improvement Program (TIP). The FL-AL TPO also created an ITS subcommittee to oversee the ITS implementation efforts in the Escambia and Santa Rosa Counties. The Escambia-Santa Rosa ITS Subcommittee meets monthly and is made up of representatives from Escambia and Santa Rosa Counties, the City of Milton, the City of Gulf Breeze, the City of Pensacola, West Florida Regional Council, and the FDOT. The group works together to ensure the ITS system is comprehensive, and includes a funding plan for the implementation and operation of a regional Advance Traffic Management System (ATMS) and a regional Traffic Management Center (TMC) and related infrastructure.

Escambia County and Santa Rosa County

Since adoption the Regional ITS Plan, the following ITS projects have been deployed in the Escambia and Santa Rosa Counties:

- In 2013, the FDOT funded a continuing contract for implementation of an Active Arterial Management System on SR 291 (Davis Highway). The system consists of approximately 2.5 miles of arterial roadway from the intersection of Davis Highway at Johnson Avenue to the intersection of Davis Highway at SR 750 (Airport Boulevard) and ends at the Pensacola Regional Transportation Management Center (RTMC). The primary goals of this system are to improve safety, congestion, emergency response, incident management, and traffic flow along Davis Highway. Signalized intersections which are integrated in the Davis Highway System include Johnson Avenue, Klinger Street, University Parkway, Olive Road, Northcross Lane, I-10 WB Ramp, I-10 EB Ramp, Bloodworth Lane, Creighton, and Burgess Road. In 2016, two additional signalized intersection were added to the Davis Highway Active Arterial Management System at Longley Avenue and Airport Blvd.
- In 2013, FDOT awarded a design-build contract for implementation of the ATMS Phase I on Brent Lane/Bayou Blvd from North Palafox Street to North 12th Avenue, on North Palafox from Brent Lane to East Fairfield Drive, and on East Fairfield Drive from North Palafox Street to North 12th Avenue. The system includes integration of 18 signalized intersections along these corridors. This project included design, construction and integration of ITS infrastructure, including ten (10) cameras, approximately 6.7 miles of fiber optic cable, an Ethernet communication network, center to center communication, Closed Circuit Television (CCTV), and modification of existing closed loop systems. The project was completed in 2015 and accepted in January 2016.
- In 2015, Escambia County entered into a continuing professional services contract with DRMP, Inc. to provide general traffic engineering operation and management services including signal retiming, transportation engineering, planning and other support services

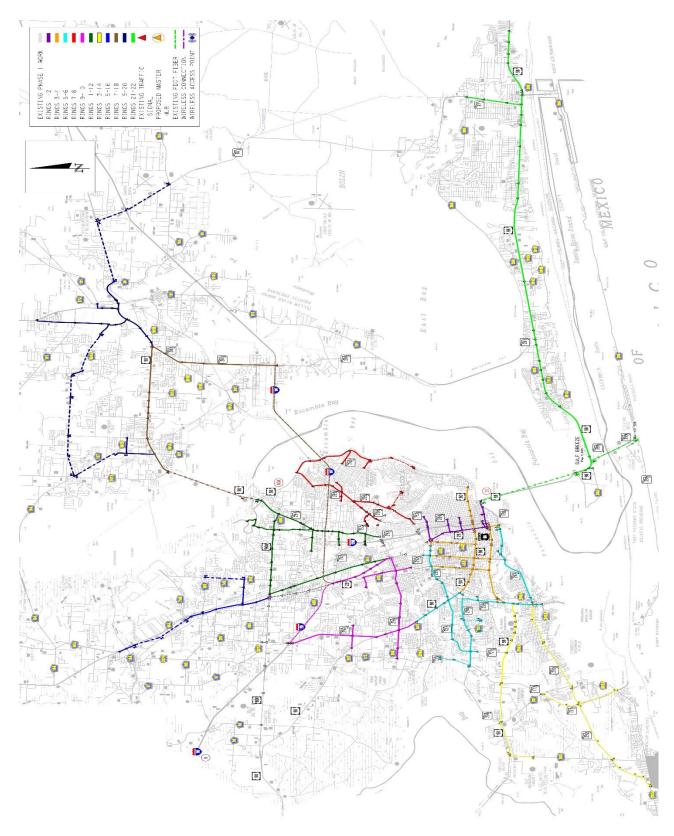
for Escambia and Santa Rosa Counties. In general, the consultant is functioning as an extension of staff for traffic engineering related services.

In 2015, the Florida Department of Transportation and City of Pensacola initiated development of the Escambia-Santa Rosa Regional ATMS Feasibility Study and Implementation Plan project. The feasibility study will define a comprehensive plan to update and modernize traffic management tools and capabilities to prepare and assist the local agencies to meet their increasingly complex future transportation challenges. The Implementation Plan will be a blueprint for the modernization of the Escambia County and Santa Rosa County signal systems. A hardline communication link will be provided throughout the region with the deployment of 144-count single-mode fiber optic cable along key highways and arterials. More than 150 miles of fiber will be deployed either through proposed underground conduit or via the utilization of existing aerial spans, creating a direct link between all devices and TMC. Isolated signals or remote corridors will be brought onto the grid with the use of wireless network communication in the interest of cost savings. Incorporating ATMS Phase I, the region will deploy a bus network topology for the backbone communications that provides redundancy between the ATMS devices and the tactically positioned master hubs. In total, the proposed work for Phase II carries an estimated cost of \$25,000,000. The completion of Phase II will provide the region with the complete infrastructure and communications necessary for a full-scale ATMS system, while providing upgraded hardware to enhance the capability of performing active arterial management functions for improved corridor operations. Phase III of the ATMS system will include the full buildout of the ATMS system including the installation of arterial Dynamic Message Signs (DMS) and structures, Road Weather Information Systems (RWIS), Microwave Vehicle Detection Systems (MVDS), Bluetooth Travel Time Sensors, central software to monitor these devices, supporting communications infrastructure and a Regional Traffic Management Center (RTMC). The estimated cost of the ATMS Phase 3 is \$26,000,000. The Escambia-Santa Rosa Regional ATMS Feasibility Study and Implementation Plan will be completed in 2016. A copy of the Escambia-Santa Rosa Regional ATMS map and construction cost estimate for ATMS Phase 2 are included in the following pages.

Lillian, Alabama

Installation of fiber optic cables is recommended along the US 98 corridor or CCTVs at the signalized intersections in the unincorporated community of Lillian in Southwest Baldwin County, Alabama. A recommendation in the Regional ITS Plan is that these signals can be monitored by a small TMC. The total estimated 2010 capital costs are \$647,031 for 56,321 feet of fiber optic cable and conduit and five CCTVs in Lillian, Alabama.

Escambia-Santa Rosa Regional ATMS Map



Escambia-Santa Rosa Regional ATMS Phase 2 Cost Estimate





















TMC Modifications Escambia

Pensacola

101-1 999-25















PREPARED BY ATKINS November 23, 2015

Version 3.0

Wireless Intersections:	SR-281/Avalon Blvd at I-10 EB
	-

US-90/SR-10 at CR-197A/Woodbine Rd

Ring No. 17/18

Dr. 90/John Lib Agbriefer Hea Nd US-90/John Lib Agbriefer Hea Nd US-90/SR-10/Gracinie S at Stears St US-90/SR-10/Cracinie S at Cardinal St US-90/SR-10/Cracinie S at Cardinal St US-90/SR-10/Cracinie S at RS-281/Aradon Blvd (**MH) US-90/SR-10/Cracinie S at RS-281/Aradon Blvd (**MH) SR-281/Aradon Blvd at Cracini Rd SR-281/Aradon Blvd at Cracini Rd
6 US-50/SR-10/Caroline St at Spears St 7 US-90/SR-10/Caroline St at Cardinal St 8 US-90/SR-10/Caroline St at CR-1974/School In 9 US-90/SR-10/Caroline St at RR-281/Avalon Blvd (**MH) 15 SR-281/Avalon Blvd at Carroll Rd 11 SR-281/Avalon Blvd at CR-1914/Mulat Rd/Commerce Rd
Or Styly Art. Uskellonine 2st et allialia as. 8. U.S. 90/SR-10/Caroline 8st at RA-281/Ardaolo Bhd (**MH) 9. U.S. 90/SR-10/Caroline 8st at RA-281/Aradon Bhd (**MH) 10. SR-281/Aradon Bhd at Carolin Rd 11. SR-281/Aradon Bhd at CR-191/A/Mulat Rd/Commerce Rd
 US-90/SR-10/Caroline St at SR-281/Avalon Blvd (**MH) SR-281/Avalon Blvd at Carroll Rd SR-281/Avalon Blvd at CArroll Rd SR-281/Avalon Blvd at CR-1914/Mulat Rd/Commerce Rd
10 SR-281/Avaion Bivd at Carroll Rd 11 SR-281/Avaion Bivd at CR-1914/Mulat Rd/Commerce Rd
11 SR-281/Avalon Blvd at CR-191A/Mulat Rd/Commerce Rd

Pa	Pay Item Number:	Description:	Unit:	Quantity:	Note:	Unit Price:	::	Total:
63	630-2-11	Conduit, F&I, Open Trench	Ŧ	22480		\$	5.33 \$	119,818.40
63	330-2-12	Conduit, F&I, Directional Bore	5	22480		s	11.60 \$	260,768.00
63	633-1-124	Fiber Optic Cable, F&I, Underground, 144 Fibers	Ή	48210		S	2.81 \$	135,470.10
63	333-2-31	Fiber Optic Connection, Install, Splice	EA	192		\$	49.53 \$	9,509.76
63	533-3-11	Fiber Optic Connection Hardware, F&I, Splice Enclosure	EA	12		s	916.75 \$	11,001.00
63	533-3-12	Fiber Optic Connection Hardware, F&I, Splice Tray	EA	24		\$	\$ 50.66	2,377.20
63	533-3-15	Fiber Optic Connection Hardware, F&I, Preterminated Patch Panel	EA	12		\$	238.82 \$	2,865.84
63	635-2-12	Pull & Splice Box, F&I, 24"X36" Cover Size	EA	17		٠,	858.43 \$	14,593.31
63	635-2-13	Pull & Splice Box, F&I, 30" X 60" Rectangular or 36" Round Cover Size	EA	12		\$ 1	1,478.04 \$	17,736.48
63	639-1-122	Electrical Power Service, F&I, Underground	EA	12		\$ 1	1,210.61 \$	14,527.32
63	639-3-11	Electrical Service Disconnect, F&I, Pole Mount	EA	12		\$	896.74 \$	10,760.88
89	641-2-12	Prestressed Concrete Pole, F&I, Type P-II Service Pole	EA	12		\$	737.36 \$	8,848.32
1/9	670-5-112	Traffic Controller Assembly, F&I, NEMA, 2 Preemption Plan	AS	13		\$ 22	\$ 00.005,22	292,500.00
1/9	676-2-121	ITS Cabinet, F&I, pole mount, 336, 24" W X 36" H X 20" D, w/ sunshields	EA	1		\$	4,500.00 \$	4,500.00
89	682-1-11	ITS CCTV Camera, F&I, Dome Enclosure - Pressurized	EA	7		\$	9,450.00 \$	66,150.00
89	684-1-1	Managed Field Ethernet Switch, F&I	EA	14		\$ 2	2,360.68 \$	33,049.52
-89	684-6-1	Wireless Communication Device, F&I, Ethernet Access Point	EA	2		\$	\$ 00:000	10,000.00
10	101-1	Mobilization	ls s	50,723.81				
10	102-1	Maintenance of Traffic	LS \$	50,723.81				
19	677-1-11	Equipment Shelter - Master Hub	EA \$	25,000.00				
99	999-25	Initial Contingency Amount	\$	114,092.37				

1,255,016.12

Ring Total:















4	Z	65
	LTO	the state of
	W.	Citera OCO
		6

			The same	
As	Z	1	5	
		1	36	
VE		1	336	
			Section	

TKINS

PREPARED BY ATKINS
November 23, 2015
Version 3.0

	749/Chemstrand Rd
Wireless Intersections:	CR-186/Kingsfield Rd at CR
	-

13 US-29/SR-95/Pensacola Blvd at 9 & Half Mile Rd

Intersections: 1 US-29/SR-95/Pensacola Blvd at 10 Mile Rd

7	2 U5-29/3K-95/Pensacola Bivd at Koberts Kd
8	US-29/SR-95/Pensacola Blvd at CR-186/Kingsfield Rd
4	US-29/SR-95/Pensacola Blwd at Tate School Rd
2	US-29/SR-95/Pensacola Bivd at CR-749/Old Chemstrand Rd
9	US-29/SR-95/Pensacola Blwd at Tree St/International Paper
7	US-29/SR-95/Pensacola Blvd at CR-184/Muscogee Rd
00	US-29/SR-95/Pensacola Blvd at CR-95A/Morris Ave
6	9 Ten Mile Rd at CR-95A/Palafox St
10	10 Ten Mile Rd at Ashton Brosnaham Dr
11	11 Ten Mile Rd at CR-749/Chemstrand Rd
12	12 CR-186/Kingsfield Rd at CR-95A/Palafox St

and and the second		11-12				100	Total
ray nem namber.	pescipuon.	Ollit.	Quality.	MOLE	,	יווו רוועכ.	
630-2-11	Conduit, red, Open Trench	5	14380		^	5.53 \$	16,642.74
630-2-12	Conduit, F&I, Directional Bore	F	14380		\$	11.60 \$	166,802.20
633-1-124	Fiber Optic Cable, F&I, Underground, 144 Fibers	T.	31859		s	2.81 \$	89,523.79
633-2-31	Fiber Optic Connection, Install, Splice	EA	340		S	49.53 \$	16,840.20
633-3-11	Fiber Optic Connection Hardware, F&I, Splice Enclosure	EA	13		s	916.75 \$	11,917.75
633-3-12	Fiber Optic Connection Hardware, F&I, Splice Tray	EA	37		s	\$ 50.66	3,664.85
633-3-15	Fiber Optic Connection Hardware, F&I, Preterminated Patch Panel	EA	13		s	238.82 \$	3,104.66
635-2-12	Pull & Splice Box, F&I, 24"X36" Cover Size	EA	10		s	858.43 \$	8,584.30
635-2-13	Pull & Splice Box, F&I, 30" X 60" Rectangular or 36" Round Cover Size	EA	13		\$	1,478.04 \$	19,214.52
639-1-122	Electrical Power Service, F&I, Underground	EA	13		s	1,210.61 \$	15,737.93
639-3-11	Electrical Service Disconnect, F&I, Pole Mount	EA	13		s	896.74 \$	11,657.62
641-2-12	Prestressed Concrete Pole, F&I, Type P-II Service Pole	EA	13		s	737.36 \$	89.585.68
670-5-112	Traffic Controller Assembly, F&I, NEMA, 2 Preemption Plan	AS	14		s	22,500.00 \$	315,000.00
676-2-121	ITS Cabinet, F&I, pole mount, 336, 24" W X 36" H X 20" D, w/ sunshields	EA	9		S	4,500.00 \$	27,000.00
682-1-11	ITS CCTV Camera, F&I, Dome Enclosure - Pressurized	EA	7		S	9,450.00 \$	66,150.00
684-1-1	Managed Field Ethernet Switch, F&I	EA	20		s	2,360.68 \$	47,213.60
684-6-1	Wireless Communication Device, F&I, Ethernet Access Point	E	3		S	\$,000.000,\$	15,000.00
101-1	Mobilization	SI	45,181.99				
102-1	Maintenance of Traffic	S SI	90,363.98				
677-1-11	Equipment Shelter - Master Hub	EA S	25,000.00				
999-25	Contingency Amount Initial	01	106.418.58				

1,170,604.39

Ring Total:















PREPARED BY ATKINS

S	
201	
m	3.0
r 2	ion
ě	ore
Ven	>
S	

1 CR-173/Bauer Rd at SW Escambia Co. Sports Complex	2 CR-297/Dogtrack Rd at CR-173/Blue Angel Parkway	3 CR-173/Blue Angel Parkway at SR-292A/Gulf Beach Hwy	4 SR-292/Sorrento Rd at CR-2924/Gulf Reach Hwy
-	7	e	4

10.598/R3-00 at 72/m4/mel Dr 10.598/R3-00 at 72/m4/mel Dr 20.598/R3-00 at 72/m4/mel Dr 20.598/R3-00 at 61xt Ave 4 US-98/R3-00 at Manh Hospital Petrsacola 5 US-98/R3-00 at Newton Way 6 US-98/R3-00 at Newton Way 6 US-98/R3-00 at Newton Way 6 US-98/R3-00 at Newton Way

Ring No. 13/14

4 St. 292/Jorenton for RC A2294/Gulf Beach Hwy St. US-89(Sts) 20 st. 54 LT-378/like Auge Pkevy (6 US-99(Sts) 20 st. 54 LT-378/like Auge Pkevy (7 US-277/Deg Track Rd 7 US-99(Sts) 30/Ullim Way (Ct. 4772/Fightabent Rd 8 St. 2320/Cull Beach Hwy at St. 2772/Fightabent Rd 5 St. 2321/Cull Beach Hwy at St. 2727/Fightabent Deg 5 St. 232/Jorenton Rd at St. 3212/Rule Angel Pkeyy 11 St. 2322/Jorenton Rd at St. 3212/Rule Angel Pkeyy 11 St. 2322/Jorenton Rd at Ct. 372/Speuer Rd

l Pkwy	
Ange	r Rd
Blue.	/Baue
it SR-173,	3-173
	d at CR-173
to Rd	to R
Sorrer	Sorrer
195/	7367

Description:	Unit:	Quantity:	Note:	7	Unit Price:	Total:
Conduit, F&I, Open Trench	7	8261		\$	5.33 \$	44,028.47
Conduit, F&I, Directional Bore	T.	8261		\$	11.60 \$	95,821.80
Fiber Optic Cable, F&I, Underground, 144 Fibers	7	17921		\$	2.81 \$	50,358.01
Fiber Optic Connection, Install, Splice	E	168		S	49.53 \$	8,321.04
Fiber Optic Connection Hardware, F&I, Splice Enclosure	Æ	9		S	916.75 \$	5,500.50
Fiber Optic Connection Hardware, F&I, Splice Tray	EA	18		\$	\$ 50.66	1,782.90
Fiber Optic Connection Hardware, F&I, Preterminated Patch Panel	Ā	9		\$	238.82 \$	1,432.92
Pull & Splice Box, F&I, 24"X36" Cover Size	EA	4		S	858.43 \$	3,433.72
Pull & Splice Box, F&I, 30" X 60" Rectangular or 36" Round Cover Size	Ā	9		S	1,478.04 \$	8,868.24
Electrical Power Service, F&I, Underground	E	17		\$	1,210.61 \$	20,580.37
Electrical Service Disconnect, F&I, Pole Mount	Æ	17		S	\$ 96.74 \$	15,244.58
Prestressed Concrete Pole, F&I, Type P-II Service Pole	Ā	17		\$	737.36 \$	12,535.12
Traffic Controller Assembly, F&I, NEMA, 2 Preemption Plan	AS	17		\$	22,500.00 \$	382,500.00
TS Cabinet, F&I, pole mount, 336, 24" W X 36" H X 20" D, w/ sunshields	Ę	1		S	4,500.00 \$	4,500.00
TS CCTV Camera, F&I, Dome Enclosure - Pressurized	Ę	00		\$	9,450.00 \$	75,600.00
Managed Field Ethernet Switch, F&I	E	18		\$	2,360.68 \$	42,492.24
Wireless Communication Device, F&I, Ethernet Access Point	EA	17		s	\$ 00:000'5	85,000.00
Mobilization	SJ	\$ 42,900.00				
Maintenance of Traffic	SI	\$ 42,900.00				

Pay Item Number: 680-2.11 680-2.12 680-2.11 680-2.21 680-2.21 680-2.21 680-2.22 680-

1,038,179.89

Ring Total:

42,900.00 42,900.00 94,379.99 SSS

Mobilization Maintenance of Traffic Initial Contingency Amount













PREPARED BY ATKINS
November 23, 2015
Version 3.0

Milig NO. 3/ 0	Intersections:		
	. Government St at Baylen St	13 SR-295/Navy Blvd at US-98	25 SR-727/Fairfield Dr at 61st Ave
2	Main St at Spring St	14 SR-295/Navy Blvd/New Warrington Rd at DeWitt Dr	26 US-90/SR-10A/Mobile Hwy at CR-341/Marlane Dr
8	Government St at Spring St	15 SR-295/New Warrington Rd at SR-294/Chief Way	27 US-90/SR-10A/Mobile Hwy at Massachusetts Ave
4	Main Stat E St	16 SR-295/New Warrington Rd at SR-298/Jackson St	28 US-90/SR-10A/Mobile Hwy at Edison Dr
5	SR-292/Barrancas Ave at Main St	17 CR-298A/Jackson St at CR-295A/Old Corry Field Rd	29 US-90/SR-10A/Mobile Hwy at Cherokee Trl
9	SR-292/Barrancas Ave at Pace Blvd	18 SR-298/Lillian Hwy at SR-173/Blue Angel Pkwy	30 US-90/SR-10A/Mobile Hwy at SR-295/New Warrington Rd
7	SR-292/Barrancas Ave at Live Oak Ave/Old Corry Field Rd	19 SR-298/Lillian Hwy at SR-727/Fairfield Dr	31 US-90/SR-10A/Mobile Hwy at SR-727/Fairfield Dr
80	s SR-292/Barancas Ave at 2nd St	20 SR-298/Lillian Hwy at 69th Ave	32 SR-298/Lillian Hwy at SR-295/New Warrington Rd
6	SR-292/Barrancas Ave at SR-295/Navy Blvd	21 SR-298/Lillian Hwy at 65th Ave	33 SR-727/Fairfield Dr at South Dakota St
1	10 SR-295/Navy Blvd at Sunset Ave	22 SR-298/Lillian Hwy at 57th Ave	34 SR-727/Fairfield Dr/SR-295/New Warrington Rd at Ruby Ave
1	11 SR-295/Navy Blvd at Winthrop Ave	23 SR-727/Fairfield Dr at Crow Rd/Jackson St	35 SR-295/Fairfield Dr at Hollywood Ave
-	12 SR-295/Navy Blvd at Walmart Super Center Entrance	24 SR-727/Fairfield Dr at Patricia Dr	36 SR-295/Fairfield Dr at CR-453/W St

Wireless Intersections:

1. GR-173/Blue Angel Parkway at Muldoon Rd

2. Jackson St at 57th Ave

3. Jackson St at 65th Ave

Existing Under Phase I (not replaced): SR-295/Fairfield Dr at Texar St

37 SR-295/Fairfield Dr at SR-292/Face Blvd 38 SR-292/Face Blvd at Herman St 39 SR-295/Fairfield Dr at L St 40 SR-292/Fairfield Dr at L St 41 Main St at A St

Description:	Unit:	Quantity:	Note:	'n	Unit Price:	Total:
Conduit, F&I, Open Trench	4	20538	88	s	5.33 \$	109,469.32
Conduit, F&I, Directional Bore	4	41077	7	S	11.60 \$	476,489.33
Conduit, F&I, Bridge Mount	4	6849	6	s	16.51 \$	113,076.99
Fiber Optic Cable, F&I, Overhead, 144 Fibers	4	35456	9	s	3.15 \$	111,686.40
Fiber Optic Cable, F&I, Underground, 144 Fibers	F.	78425	5	S	2.81 \$	220,374.25
Fiber Optic Connection, Install, Splice	EA	300	0	s	49.53 \$	14,859.00
Fiber Optic Connection Hardware, F&I, Splice Enclosure	EA	ě	6	S	916.75 \$	35,753.25
Fiber Optic Connection Hardware, F&I, Splice Tray	EA	5	1	S	\$ 50.66	5,051.55
Fiber Optic Connection Hardware, F&I, Preterminated Patch Panel	EA	ř	39	S	238.82 \$	9,313.98
Pull & Splice Box, F&I, 24"X36" Cover Size	EA	3	31	S	858.43 \$	26,611.33
Pull & Splice Box, F&I, 30" X 60" Rectangular or 36" Round Cover Size	EA	ě	6	s	1,478.04 \$	57,643.56
Junction Box, F&I, Mounted	EA		3	\$	842.56 \$	2,527.68
Electrical Power Service, F&I, Underground	EA	ř	39	s	1,210.61 \$	47,213.79
Electrical Service Disconnect, F&I, Pole Mount	EA	ř	6	S	896.74 \$	34,972.86
Prestressed Concrete Pole, F&I, Type P-II Service Pole	EA	ñ	6	S	737.36 \$	28,757.04
Traffic Controller Assembly, F&I, NEMA, 2 Preemption Plan	AS	4	4	s	22,500.00 \$	990,000.00
ITS Cabinet, F&I, pole mount, 336, 24" W X 36" H X 20" D, w/ sunshields	EA		1	s	4,500.00 \$	4,500.00
ITS CCTV Camera, F&I, Dome Enclosure - Pressurized	EA	2	2	s	9,450.00 \$	207,900.00
Managed Field Ethernet Switch, F&I	EA	4	2	S	2,360.68 \$	106,230.60
Wireless Communication Device, F&I, Ethernet Access Point	EA		4	S	\$ 00:000'5	20,000.00
Mobilization	SI	\$ 131,121.55				
Maintenance of Traffic	SI	\$ 131,121.55				
Equipment Shelter - Master Hub	EA	\$ 25,000.00				
Contingency Amount Initial		\$ 290,967.40				
			Ring Total:		s	3,200,641.43

Any Item Number: 690-211 (690-21) (690-













MILITON CENTER STATE STA	ESCAMBIA/SANTA ROSA COUNTY REGIONAL ATMS MASTERPLAN QUANITITES - Per Network Ring	PREPARED BY ATKINS November 23, 2015	Version 3.0		13 US-90/SR-10A/Cerbantes St at CR-443/E St 292/Barrancas Ave 37 Business US-98/SR-30/Garden St at SR-292/Barrancas Ave	14 US-9/SR-10A/Cerbantes St at SR-292/Pace Blvd 26 CR-453/W St at Jackson St 38 Business US-98/SR-30/Garden St at A St	15 U-90/SR-10A/Cenhanes st at T St. 27 CR-453/W St at Moreno St 39 Business US-98/SR-30/Garden St at Spring St	16 U-59/SR-10A/Cerbanes s at CR-453/W St 28 CR-453/W St at Avery St 40 Business US-98/SR-30/Garden St at Baylen St at Avery St 40 Business US-98/SR-30/Garden St at Baylen St 40 Business US-98/SR-30/Garden St at Baylen St 40 Business US-98/SR-30/Garden St 40 Business US-98/SR-30	17 US-90/SR-10A/Cerbanes S at Shoemaker St 28/SR-30H/Garden St at Palafox St 20 CR453/W St at Scott St 49 Business US-98/SR-30H/Garden St at Palafox St	18 U5-90/SR-10A/Cerbanes S at Green St 30 CR-295A/Old Corry Field Rd at SR-294/Chiefs Way 42 Business US-96/SR-30/Garden St at Iefferson St 20 CR-295A/Old Corry Field Rd at SR-294/Chiefs Way 42 Business US-96/SR-30/Garden St at Iefferson St 20 CR-295A/Old Corry Field Rd at SR-294/Chiefs Way 42 Business US-96/SR-30/Garden St at Iefferson St 20 CR-295A/Old Corry Field Rd at SR-294/Chiefs Way 42 Business US-96/SR-30/Garden St at Iefferson St 20 CR-295A/Old Corry Field Rd at SR-294/Chiefs Way 42 Business US-96/SR-30/Garden St at Iefferson St 20 CR-295A/Old Corry Field Rd at SR-294/Chiefs Way 42 Business US-96/SR-30/Garden St at Iefferson St 20 CR-295A/Old Corry Field Rd at SR-294/Chiefs Way 42 Business US-96/SR-30/Garden St 20 CR-295A/Old Corry Field Rd at SR-294/Chiefs Way 42 Business US-96/SR-30/Garden St 20 CR-295A/Old Corry Field Rd at SR-294/Chiefs Way 42 Business US-96/SR-30/Garden St 20 CR-295A/Old Corry Field Rd at SR-294/Chiefs Way 42 Business US-96/SR-30/Garden St 20 CR-295A/Old Corry Field Rd at SR-294/Chiefs Way 42 Business US-96/SR-30/Garden St 20 CR-295A/Old Corry Field Rd at SR-294/Chiefs Way 42 Business US-96/SR-30/Garden St 20 CR-295A/Old Corry Field Rd at SR-294/Chiefs Way 42 Business US-96/SR-30/Garden St 20 CR-295A/Old Corry Field Rd At SR-294/Chiefs Way 42 Business US-96/SR-30/Garden St 20 CR-295A/Old Corry Field Rd At SR-294/Chiefs Way 42 Business US-96/SR-30/Garden St 20 CR-295A/Old Corry Field Rd At SR-294/Chiefs Way 42 Business US-96/SR-294/Chiefs Way 42 Busine	19 CR-443/E stat Avery St 30/Garden St at Taragona St	20 CR-443/E St at Jordan St. 32 Business US-98/SR-30/Navy Bivd at CR-2954/Old Corry Field Rd 44 SR-295/SR-7127/SR-7127/Fexa Dr at CR-443/E St at Jordan St.		22 CR-443/E St at Moreno St 34 Business US-98/SR-30/Navy Blvd at CR-453/W St	23 SR-292/Pace Blvd at Jackson St 35 Business US-98/SR 30/Navy Blvd at SR-292/Pace Blvd	24 SR-292/Pace Blvd at Londan St 36 Business U5-98/5R-30/Garden St at E St
A TOPING	ESCAN				a			US-90/SR-10A/Cerbantes St at SR-289/9th Ave 16 US-90/SR-11		Dr		US-90/SR-10A/Cerbantes St at US-29/SR-95/Palafox St			11 US-90/SR-10A/Cerbantes St at Spring St	
SACOLA				Intersections:	1 US-90/SR-10A/C ₆	2 US-90/SR-10A/Ce	3 US-90/SR-10A/CE	4 US-90/SR-10A/CE	5 US-90/SR-10A/Ce	6 US-90/SR-10A/Ce	7 US-90/SR-10A/CE	8 US-90/SR-10A/CE	9 US-90/SR-10A/CE	10 US-90/SR-10A/Ce	11 US-90/SR-10A/Ce	12 US-90/SR-10A/Cerbantes St at A St

Ring No. 3/4

Description:	Unit:	Quantity:	Note:	5	Unit Price:	Total:	
Conduit, F&I, Open Trench	-F	20894		S	5.33 \$	111,363.24	
Conduit, F&I, Directional Bore	F.	41787		s	11.60 \$	484,733.07	
Conduit, F&I, Bridge Mount	F)	6861		s	16.51 \$	113,275.11	
Fiber Optic Cable, F&I, Overhead, 144 Fibers	7	17263		s	3.15 \$	54,378.45	
Fiber Optic Cable, F&I, Underground, 144 Fibers	F)	72681		S	2.81 \$	204,233.61	
Fiber Optic Connection, Install, Splice	EA	320		S	49.53 \$	15,849.60	
Fiber Optic Connection Hardware, F&I, Splice Enclosure	EA	44		S	916.75 \$	40,337.00	
Fiber Optic Connection Hardware, F&I, Splice Tray	EA	99		S	\$ 50.66	5,546.80	
Fiber Optic Connection Hardware, F&I, Preterminated Patch Panel	EA	44		s	238.82 \$	10,508.08	
Pull & Splice Box, F&I, 24"X36" Cover Size	EA	24		S	858.43 \$	20,602.32	
Pull & Splice Box, F&I, 30" X 60" Rectangular or 36" Round Cover Size	EA	44		S	1,478.04 \$	65,033.76	
Junction Box, F&I, Mounted	EA	10		S	842.56 \$	8,425.60	
Electrical Power Service, F&I, Underground	EA	44		s	1,210.61 \$	53,266.84	
Electrical Service Disconnect, F&I, Pole Mount	EA	44		s	\$ 96.74 \$	39,456.56	
Prestressed Concrete Pole, F&I, Type P-II Service Pole	EA	44		s	737.36 \$	32,443.84	
Traffic Controller Assembly, F&I, NEMA, 2 Preemption Plan	AS	44		S	22,500.00 \$	990,000.00	
ITS CCTV Camera, F&I, Dome Enclosure - Pressurized	EA	22		S	9,450.00 \$	207,900.00	
Managed Field Ethernet Switch, F&I	EA	44		S	2,360.68 \$	103,869.92	
Mobilization	SI	128.061.19					
Maintenance of Traffic	SJ	128,061.19					
Equipment Shelter - Master Hub	EA	25,000.00					
Initial Contingency Amount		284,234.62					

Pay Item Number: 692-211 692-211 692-212 692-213 692-2

3,126,580.80

Ring Total:













Existing Under Phase I (not replaced): 1 US-29/SR-95/Palafox St at SR-752/Texar Dr (**MH)

PLORIDA	

ESCAMBIA/SANTA ROSA COUNTY REGIONAL ATMS MASTERPLAN QUANITITES - Per Network Ring

13 US-29/SR-95/Palar	13 US-29/SR-95/Palarox St at Blount St	25 SR-752/Texar Dr at 12th Ave
----------------------	--	--------------------------------

17 SR-291/DR MLK JR Dr at Blount St	16	16 US-29/SR-95/Palafox St at Cross St/I ponard St
	17	SR-291/DR MLK JR Dr at Blount St

מון בסיל מון ווודונטון מו מוסמוור מו	Blount St at Davis Hwy	Blount St at SR-289/9th Ave	20 Jordan St at SR-289/9th Ave	21 SR-291/DR MLK JR Dr at Maxwell SI
	18	19	20	21

Intersections:

1.58-5/30/S1-5/96/Surfront Plany at 17th Ave 2.58-30/Chase St at 156-15/6 sufform Plany at 17th Ave 3.83-30/Chase St at 10/S-3/9 sub-Ave 4.0 Chase St at 10/S-3/9 sub-Ave 4.0 Chase St at 10/S-3/9 sub-Ave 5.10 Chase St at Baylen St 6.0 Chase St at Baylen St 7.0 Gegory St at 15th Ave 3.0 Gegory St at 15th Ave 3.0 Gegory St at 15th Ave 3.0 Gegory St at 15th Ave 3.10 Gegory St at 15th

Ring No. 1/2

2/Texar Dr		Ave
SR-291/DR MIK JR Dr at SR-752/Texar D	23 SR-752/Texar Dr at Davis Hwy	1 SR-752/Texar Dr at SR-289/9th
22	23	54

132/ IEARI DI REDAVIS FIMÀ	24 SR-752/Texar Dr at SR-289/9th Ave	
C C3	24 SR	
2	'n	

24 SR-752/Texar Dr at SR-289/9th Ave				
24 SR-752/Te	ANI OI OL OUVISTIMY	xar Dr at SR-289/9th Ave		
	21 /2C/ 11C C3	24 SR-752/Te		

	Unit:	Quantity:	Note:	7	Unit Price:		Total:
	F	9898		\$	5.33	ş	46,294.60
	7	17371		~	11.60	s	201,507.47
	F)	2916		S	16.51	s	48,143.16
44 Fibers	F.	3801		S	3.15	S	11,973.15
d, 144 Fibers	H	31707		S	2.81	s	89,096.67
95	EA	244		S	49.53	s	12,085.32
-&I, Splice Enclosure	EA	25		S	916.75	s	22,918.75
F&I, Splice Tray	E	37		\$	99.05	s	3,664.85
-&I, Preterminated Patch Panel	E	25		S	238.82	s	5,970.50
er Size	Ā	13		S	858.43	s	11,159.59
ctangular or 36" Round Cover Size	EA	25		S	1,478.04	s	36,951.00
	EA	4		S	842.56	s	3,370.24
rground	Ā	25		S	1,210.61	s	30,265.25
ole Mount	EA	25		\$	896.74	s	22,418.50
e P-II Service Pole	EA	25		S	737.36	s	18,434.00
MA, 2 Preemption Plan	AS	25		S	22,500.00	S	562,500.00
sure - Pressurized	EA	13		S	9,450.00	s	122,850.00
	EA	25		s	2.360.68	S	59.017.00

Description:	Unit:	Quantity:	Note:	5	Unit Price:	
Conduit, F&I, Open Trench	F)	9898		s	5.33	s
Conduit, F&I, Directional Bore	5	17371		\$	11.60	s
Conduit, F&I, Bridge Mount	F)	2916		S	16.51	s
Fiber Optic Cable, F&I, Overhead, 144 Fibers	F)	3801		S	3.15	S
Fiber Optic Cable, F&I, Underground, 144 Fibers	4	31707		\$	2.81	S
Fiber Optic Connection, Install, Splice	EA	244		S	49.53	S
Fiber Optic Connection Hardware, F&I, Splice Enclosure	EA	25		\$	916.75	s
Fiber Optic Connection Hardware, F&I, Splice Tray	EA	37		\$	99.05	S
Fiber Optic Connection Hardware, F&I, Preterminated Patch Panel	EA	25		\$	238.82	s
Pull & Splice Box, F&I, 24"X36" Cover Size	E	13		\$	858.43	s
Pull & Splice Box, F&I, 30" X 60" Rectangular or 36" Round Cover Size	EA	25		S	1,478.04	s
Junction Box, F&I, Mounted	EA	4		\$	842.56	s
Electrical Power Service, F&I, Underground	EA	25		\$	1,210.61	s
Electrical Service Disconnect, F&I, Pole Mount	EA	25		S	896.74	s
Prestressed Concrete Pole, F&I, Type P-II Service Pole	EA	25		S	737.36	s
Traffic Controller Assembly, F&I, NEMA, 2 Preemption Plan	AS	25		\$	22,500.00	S
ITS CCTV Camera, F&I, Dome Enclosure - Pressurized	EA	13		S	9,450.00	S
Managed Field Ethernet Switch, F&I	ā	25		\$	2,360.68	S
Mobilization	SI	\$ 65,431.00				
Maintenance of Traffic	SJ	\$ 65,431.00				
Equipment Shelter - Master Hub	E	\$ 25,000.00				
Contingency Amount Initial		\$ 146,448.21				
			Ring Total:			

Any Item Number: 680-211 680-212 680-213 680-2

1,610,930.26















				7	2000
		Z	1		(
1	0 7	Ĕ	1	100.	7
j		Ę	1	0	16
	ı	1	1		
				10	

PREPARED BY ATKINS	PREPARED BY ATKINS November 33, 2015				20.000.00	4.000.00	26,000.00	15,000.00	30,000.00	4,000.00	20,000.00	5,000.00	,	154,000.00		50,000.00	4,000.00	26,000.00	20,000.00	45,000.00	4,000.00	20,000.00	5,000.00	,	174,000.00	328,000.00	32,800.00	36,080.00	00 000 000
PREPARED BY ATKINS	PREPARED BY ATKINS November 33, 2015 Version 3.0 V			Total:	\$. 45	···	·s	S	s	s	s	S	s	Total:	s	s	s	s	s	s	s	s	s	s	s	s	S	
PREPARED BY ATK November 13,2015 Version 3.0 1	PREPARED BY ATK November 13,2015 Version 3.0 1			ě	50,000,00	4.000.00	26,000.00	15,000.00	30,000.00	4,000.00	20,000.00	5,000.00	٠		ë	50,000.00	4,000.00	26,000.00	20,000.00	45,000.00	4,000.00	20,000.00	5,000.00				32,800.00	36,080.00	
it: Quantity; Note: 1	it: Quantity: Mote: Countity:	TKINS	3	Unit Pric	S	· •	· vs	S	s	s	s	s	S		Unit Pric	S	s	s	s	S	s	s	s	s			s	s	
it: Quantity; Note: 1	it: Quantity: Mote: Countity:	ARED BY	Version 3.0																										
ft: Quantity: 1	ft: Quantity; 1 1 1 1 1 1 1 1 1 1 1 1 1 1 1 1 1 1 1	PREP	2																										
# #	<u></u>			Note:											Note:														
# #	ži ži				-			1	1	1	1	T	1			Н	П	1	Ţ	1	П	1	1	1			1	Н	
Unit: E A A A A A A A A A A A A A A A A A A	و به الله الله الله الله الله الله الله ا			Quantity:											Quantity:														
				Unit:	EA	A	LS	LS	SI	LS	LS	LS.	LS		Unit:	EA	EA	LS	LS	LS	LS	LS	LS	LS			LS	LS	

Description:
Video Montro Wall
Video Montro Wall
Vorkstations and Printers
Nework WringStayment
Electrical Ulighting Modifications
Arch Metabania Monifications
Workstation Consoles
Software Licenses
Building Permits
Servers and Central Management Software

101-1

Pensacola

Description:
Videa Montrate Wall
Videa Montrate Wall
Videa Montrate Wall
Videa Montrate Wall
Returning Equipment
Returning Lighting Modifications
Arch Machanical Mondifications
Workstation Consoles
Software Lenses
Building Permits
Servers and Central Management Software

TMC Modifications Escambia

Okaloosa-Walton TPO

Okaloosa County

Okaloosa County has an extensive ITS system already in place according to the Regional ITS Plan adopted by the Okaloosa-Walton TPO on September 16, 2010, through Resolution O-W 10-27. According to the Regional ITS Plan, Okaloosa County would benefit from additional fiber optic cable, CCTVs, and DMSs.

The crossing of the Mid-Bay Bridge with fiber, as recommended in the Regional ITS Plan is complete and will enhance the county's traffic control communication system that allows for incident management and evacuation surveillance over the bridge. Wireless communication installations have been installed to connect additional intersections to the system along the western portion of US 98 including Hurlburt Field and west to the county line. The Mid-Bay bridge signalized intersection on SR 20 and the intersections on SR 85, north of US 90, in Crestview at Stillwell Ave, Garden Street, and Airport Road have been added to the advanced traffic control system. Okaloosa County has also completed a signal retiming project for signals on SR 20 in the City of Niceville area. Before-and-after travel time study shows a significant reduction in average travel times of 10 percent overall during the weekdays and 22 percent during the PM peak hour weekday period. Table 1 shows the progress of ITS system implementation in Okaloosa County.

Table 1 - Existing Inventory, Future ITS Needs, and 2016 Progress for Okaloosa County

Okaloosa County- Incom	porated and	Unincorporated			
Item	Unit	Existing	Future	Projected Cost	Complete
		(2010)		(2010)	(2016)
Signalized	Each	141	*	N/A	N/A
Intersections	Each	141	·		
Wireless	Linear	12,543	*	N/A	N/A
Communication	Feet	12,343	·	IN/A	IV/A
Fiber Optic Cable and	Linear	404,756	168,984	\$1,858,824	118,200
Conduit	Feet	404,730	100,904	\$1,030,024	110,200
Cameras	Each	19	48	\$264,000	76
DMS	Each	1	6	\$960,000	None
TMC	Each	1	*	N/A	N/A

^{*}No future needs are identified in the Regional ITS Plan.

The County's goal is to have monitoring capabilities at nearly all signalized intersections. Currently, 76 CCTVs exists throughout Okaloosa County at intersections in the following areas:

- South County Fort Walton Beach, Shalimar, Mary Esther Urbanized Area (excluding Destin) 39 CCTVs
- Destin Area 12 CCTVs
- Niceville/Bluewater 14 CCTVs
- Crestview Area 11 CCTVs

Walton County

Fiber optic cable along with CCTV cameras and DMS are also recommended in Walton County. Fiber optic cable is not proposed to extend from DeFuniak Springs to US 98. Development is sparse on US 331 and connecting cable is not cost feasible. A TMC is also not feasible in this county. However, small control rooms in existing offices will allow existing staff to monitor ITS systems in each maintaining agency.

Walton County has entered into a JPA with FDOT in the amount of \$100,000. The JPA has allowed procurement of a traffic engineer to facilitate ITS deployment in Walton County. The new traffic engineer, funded through the JPA, will maximize the capabilities and optimization of the existing system of traffic signals within the county, and perform other valuable traffic operations and engineering duties throughout the region. After covering salary expenses, the budget for this project will fund resources to support the traffic engineer's work. Table 2 shows the progress of ITS implementation in Walton County and the City of DeFuniak Springs.

Table 2 - Existing Inventory, Future ITS Needs, and 2016 Progress for Walton County and City of DeFuniak Springs

Walton County					
Item	Unit	Existing	Future	Projected Cost	Complete
		(2010)		(2010)	(2016)
Signalized	Each	22	*	N/A	25
Intersections	Lacii	22			
Fiber Optic Cable and	Linear	None	190,363	\$2,093,993	None
Conduit	Feet	None	190,303	\$2,093,993	None
Cameras	Each	None	10	\$55,000	None
DMS	Each	None	4	\$640,000	None
TMC Small Office	Each	None	1	\$10,575	None
City of DeFuniak Spring	gs				
Signalized	Each	9	*	N/A	N/A
Intersections	Each	9	•		
Fiber Optic Cable and	Linear	None	24.502	\$270,512	None
Conduit	Feet	none	24,592	\$410,312	
Cameras	Each	None	6	\$33,000	None
TMC small office	Each	None	1	\$10,575	None

^{*}No future needs are identified in the Regional ITS Plan.

Bay County TPO

According to the Regional ITS Plan, Bay County has numerous signalized intersections and roadway corridors that could benefit from ITS expansion, particularly in the City of Panama City Beach. Growth of the beach area continues, and the signals on the beach need to be coordinated with the TMC. In addition, extending the ITS network on US 231 would benefit this major corridor. Adding CCTVs and additional fiber cable for coordination of signals can be controlled by the existing TMC.

Many of the ITS future needs recommended in the Regional ITS Plan have been funded since 2010 to include installation of over 450,000 linear feet of fiber optic cable and conduit. In addition, one Remote Weather Information System was installed. See Table 3 for a progress of ITS system implementation in Bay County.

Table 3 - Existing Inventory, Future ITS Needs, and 2016 Progress for Bay County

Bay County- Incorporat	ed and Unin	corporated			
Item	Unit	Existing	Future	Projected Cost	Complete
		(2010)		(2010)	(2016)
Signalized	Each	178	*	N/A	178
Intersections	Each	170			
Fiber Optic Cable and	Linear	250 670	250 400	\$2.054.490	450 612
Conduit	Feet	250,679	359,499	\$3,954,489	459,613
Cameras	Each	43	25	\$137,500	86
DMS	Each	4	5	\$800,000	5
TMC	Each	1	*	N/A	1
Weather Station	Each	1	*	N/A	1

^{*}No future needs are identified in the Regional ITS Plan.

Summary

The goal of this progress report on TPO implementation of the recommendations outlined in the Regional ITS Plan that was adopted in September 2010, is to remind the TPO partners in the region that the vision is to create a looped ITS system that integrates the ITS systems built in each TPO area and provides a compatible and seamless ITS link. If there is a break in the link, other ends of the looped system can communicate, providing information for movement of freight, emergency vehicles and the traveling public. There is a clear economic benefit to looping the systems. The first priority is to build reliable and compatible systems within each TPO area and to work with the FDOT on creating a seamless ITS network.

Committee of the Whole

Meeting Date: 05/11/2017

Issue: Beulah Interchange and Roadway Project

From: Joy D. Blackmon, P.E., Director

Information

Recommendation:

Beulah Interchange and Roadway Project

(Joy Blackmon/ Colby Brown/ATKINS - 90 min)

A. Board Discussion

B. Board Direction

Attachments

Presentation

4.



Beulah Road Widening / I-10 Interchange / Beulah Expressway

COMMITTEE OF THE WHOLE WORKSHOP
BOARD OF COUNTY COMMISSIONERS

Board Chambers
Suite 100
Ernie Lee Magaha Government Building - First Floor
221 Palafox Place

9:00 a.m.



Key NEPA Concepts

Integrated Project

The proposed action shall

- 1. Connect logical termini and be of sufficient length to address environmental matters on a broad scope
- 2. Have independent utility
- 3. Do not restrict consideration of alternatives for other reasonably foreseeable improvements

Logical Termini

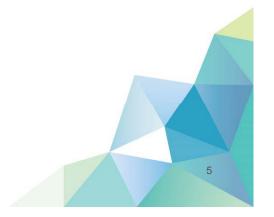
Defined as having

- Rational end points for a transportation improvement
- Rational end points for a review of the environmental impacts

What is Segmentation?

Segmentation under NEPA occurs where a transportation need extends throughout the entire corridor, but environmental issues and transportation need are discussed for only a segment of the corridor.

- Not allowed under NEPA.
- Is allowed for design, right-of-way, and construction.



Independent Utility

- Would not require a collective EIS
- Does not require or force other improvements
- Not interdependent on the larger action for its justification



Interchange Access Request Steps

Step 1 Project Concept / Approach

- Project Concept / Initialization
- Methodology Letter of Understanding / Interchange Coordination Meetings



Step 2 Transportation Analysis

- Existing Conditions
- Project Traffic Development
- Alternative Evaluation and Recommendation



Step 3 Determination of Engineering and Operational Acceptability

Interchange Justification Report / Interchange Coordination Meetings

- FHWA Eight Policy Points are met
- New or Modified Access to Limited Access Highways on the State Highway System
- Funding Plan

Step 4 NEPA Acceptance

- Class of Action Determination
- NEPA Analysis
- IAR Acceptance / NEPA Acceptance
 - One-step process
 - Two-step process
- Approval is for Both NEPA and the IAR

FHWA Eight Policy Points

Additional Access to the Interstate System

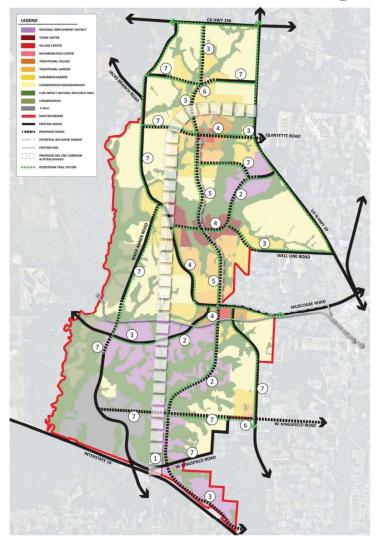
- 1. Existing infrastructure insufficient
- 2. Identify all reasonable alternatives
- 3. No significant adverse effect on Interstate safety or operation
- 4. Access point(s) connects to a public road only
- 5. Consistent with land use and transportation plans
- 6. Supported by a comprehensive interstate network study
- 7. Coordination with development that generated the need for the change in access has occurred
- 8. Information on environmental process provided

Policy Application

- Applicable regardless of funding
- Not applicable to toll roads unless federal funds were used
- Each entrance or exit point is an access point
- Must be closely coordinated with planning and environmental policies.

Beulah Expressway Project

Project Planning Documentation



- FATPO 2040 LRTP (as the Beulah widening, I-10 Interchange, and US 29 Connector)
 - Interchange ranks second on the FATPO 2018-2022 SIS Priority List
 - Beltway (as US 29 Connector) ranks fourth on the FATPO 2018-2022 SIS Priority List
- NFTCA 2013 Master Plan (updated 2016) ranks 25th overall
- Mid-West Escambia Sector Plan and Detailed Specific Area Plans

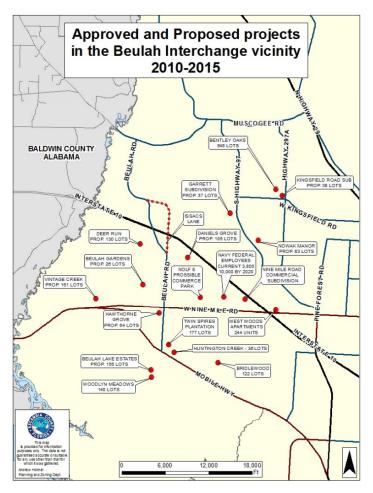
What is the Project?

- High speed four-lane, divided principal arterial highway
- Controlled or Limited Access
- Includes new interchange at I-10

What is its Purpose?

- Provide external and internal regional connectivity
- Accommodate future traffic demand
- Additional emergency evacuation route

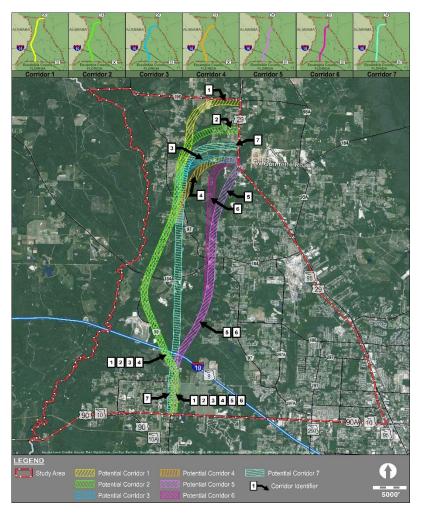
What has been accomplished to date?



- Interchange Feasibility Report to FHWA (2012)
- FDOT initiates IJR / County initiates Beltway Corridor Study (2013)
- Developer intervention to expedite the I-10 interchange (2014)
- Coordination with FHWA/FDOT to justify expediting interchange (2014)
- Committee of the Whole (3/12/2015)
- Commission Meeting (3/19/2015)
- Continued coordination with FHWA/FDOT to justify expediting interchange (2015)
- Corridor study reinitiated (late 2015)
- Draft ACE Report submitted (1/2017)
- Individual Commissioner meetings (2/2017)
- Agenda Review Meeting and Commission Meeting (4/20/2017)
- Submitted Draft ACE Report (without recommendations) into the EST for review

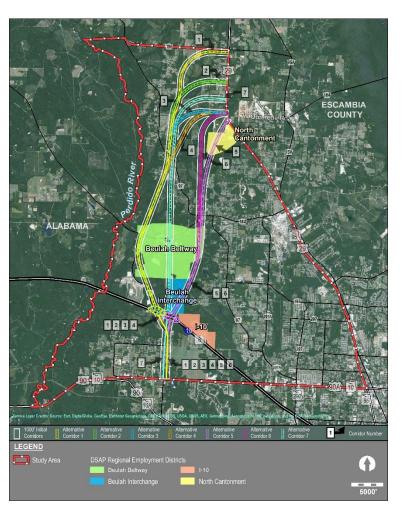
Alternative Corridor Evaluation

How were the corridors developed?



- Purpose and Need
- Data Collection
- Field review
- Land Suitability Mapping
- Design Criteria

Consistency with the Sector Plan and DSAPS



- Bee Line Expressway
- Connectivity with Regional Employment Districts
- Connectivity with Regional Town Center
- Connectivity with Intermodal Facilities
- Consistency with adjoining land uses

How were the Corridors Evaluated?

- Evaluation Categories:
 - Purpose and Need;
 - Environmental Resources;
 - Cost, Traffic Operations, and Engineering
- Comparative Analysis

Alternative Corridor	Evaluation Category Scores							
	Purpose and Need	Environmental				Costs,	Total	Overall
		Social Environment	Cultural Resources	Natural Environment	Physical Environment	Engineering, and Operations	Score	Rank
1	42	43	8	107	11	33	244	7
2	42	46	8	80	12	27	215	6
3	39	34	8	75	10	20	186	3
4	43	25	8	72	9	21	178	2
5	57	30	2	53	5	19	166	1
6	49	25	5	79	3	27	188	4
7	42	19	4	89	10	26	190	5

Other Considerations

- Reasonability Analysis
- USCOE Least Environmentally Damaging Practicable Alternative

Estimated Schedules and Costs

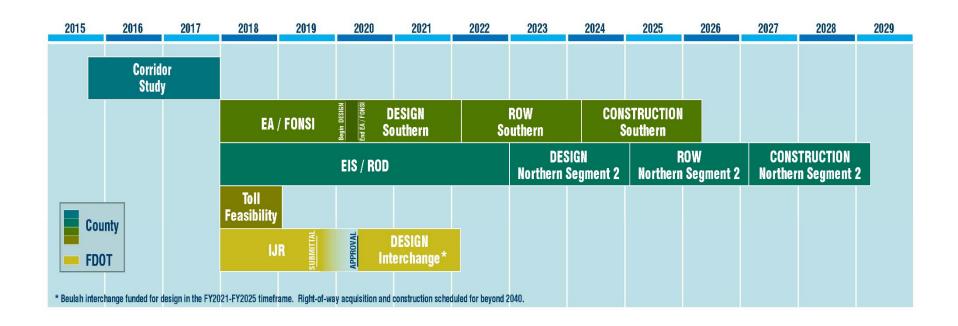
General Costs and Anticipated Schedules

Phase	Description	Estimated Costs (in millions)	Estimated Start Date	Estimated Completion Date
Planning	Corridor Study	\$0.27	Oct 2015	Dec 2017
PD&E	EA Southern Project	\$1.75	Jan 2018	May 2020
PD&E	EIS Northern Project	\$3.30	Jan 2018	Dec 2022
Design and Permitting	Southern Project (Nine Mile Road to I-10) (4-Lane)	\$1.90	Feb 2020	Feb 2022
Design and Permitting	Northern Project Segment 2 Phase 1 (initial 2-lane from I-10 to Muscogee)	\$7.85	Jan 2023	Jan 2025
Design and Permitting	Northern Project Segment 3 Phase 1 (initial 2-lane from Muscogee to US 29)	\$15.00	Jan 2030	Jan 2032
Right-of-Way Acquisition	Southern Project (4-Lane)*	\$0.50	Mar 2022	Mar 2024
Right-of-Way Acquisition	Northern Project Segment 2 Phase 2 (4-lane from I-10 to Muscogee)	\$0.90	Feb 2025	Feb 2027
Right-of-Way Acquisition	Northern Project Segment 3 Phase 2 (4-lane from Muscogee to US 29)	\$2.00	Feb 2032	Feb 2034
Construction	Southern Project (4-Lane)*	\$12.70	Apr2024	Apr 2026
Construction	Northern Project Segment 2 Phase 1 (initial 2-lane from I-10 up to Muscogee without interchanges)	\$52.10	Mar 2027	Mar 2030
Construction	Northern Project Segment 3 Phase 1 (2-lane from Muscogee to US 29 with 3 interchanges)	\$99.30	Mar 2034	Mar 2037
Southern Project Cost	Total Design, Right-of Way Acquisition, and Construction	\$15.10	-	-
Northern Project Cost	Total Design, Right-of Way Acquisition, and Construction (both stages)	\$177.15	-	-
Total PD&E/Design Costs	Total PD&E and Design Costs for all Segments, Phase 1 (2-Lane North of I-10, 4-lane South of I-10)	\$30.07		
Total Right-of-Way Costs	Total Right-of-Way Costs for all Segments (2-Lane North of I-10, 4-lane South of I-10)	\$3.40		
Total Construction Costs	Total Construction Costs for all Segments, Phases 1 and 2 (4-lane south of I-10, 2-lane north of I-10)	\$164.1		
Total Project Costs	Total Costs for all Segments (4-lane south of I-10, 2-lane north of I-10)	\$197.57		

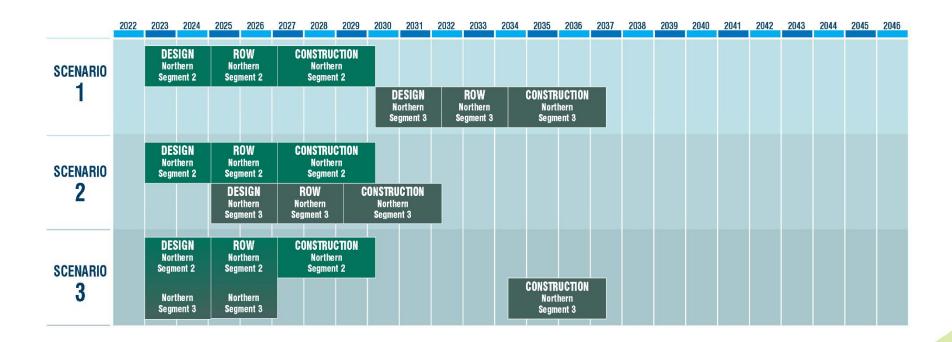
^{*}The above cost and scheduling estimates do not include the costs or schedule for the design, right-of-way acquisition, and construction of the interchange. The most recent CFP shows interchange design in the 2021-2025 timeframe and no right-of-way or construction costs within 2040.

ATKINS

Generalized Project Schedule



Northern Project Staged Construction Scenarios



Project in the FATPO Cost Feasible Plan

- US 29 Connector (Beulah Widening) from US 90A to north of I-10.
- Beulah Interchange with I-10
- US 29 Connector (Northern Project) from I-10 to US
 29

What are the implications for the Beulah Expressway and Interchange Projects?

- The ACE Report is needed to identify interchange location
- FDOT reinitiates the IJR analysis and County begins EA and EIS
 - Interchange alternatives needed for EA analysis
 - EA analysis is needed for the IJR/IAR approval
- LDCA for the Southern Project EA is also approval of IJR/IAR.
- Design/Construction for the Southern Segment requires Independent Utility or EIS must continue on Northern Project.
- The first segment of the Northern Project must be completed to provide access to I-10 from north of I-10

How can Washington Help?

- Persuade FHWA /FDOT to accept Independent Utility based on Economic Development Transportation Needs
- Provide Project Funding, especially for the Interchange development phases

Next Steps

- May-June 2017 FDOT and ETAT review Draft ACE Report.
- June-July 2017 Corridor Public Workshop
- August 2017 County identifies recommended alternative(s)
- October 2017 Second Corridor Public Workshop
- November 2017 Final ACE Report submitted
- December 2018 FDOT EMO issues Class of Action Determinations
- January 2018 County to initiate Toll Feasibility Study, EA and EIS

Committee of the Whole

Meeting Date: 05/11/2017

Issue: Safe Neighborhood Sidewalk Plan

From: Tonya Gant, Director

Information

5.

Recommendation:

Safe Neighborhood Sidewalk Plan

(Clara Long/Nick Jordan/Don Christian/Wes Moreno - 30 min)

A. Board Discussion

B. Board Direction

Attachments

SN Sidewalk Presentation May2017

SRTS Sidewalk Plan May2017

BCC Resume SN Presentation COW042517

DRAFT

Safe Neighborhood Sidewalk Workplan

Presented to
Board of County Commissioners

May 11, 2017



PLAN A – Safe Neighborhood (SN) Sidewalk Projects

	Location		Linear Feet	\$150/ Linear Foot w/ drainage	
Wedgewood	Pinestead from Hwy	•	2 200	\$490,000	\$240,000
D3	(Community	Cerner)	3,200	\$480,000	\$240,000
Myrtle Grove D2	Jackson St. from Ne	•	7,800	\$1,170,000	\$585,000
Myrtle Grove D2	72nd Ave. from to Highw		6,800	\$1,190,000	\$1,020,000
Ensley D3	Chemstrand Rd. fro to Johnso	_	4,900	\$1,500,000	\$1,500,000
		Totals	,	\$4,340,000	\$3,345,000

PLAN B – Safe Neighborhood Projects leveraged with Safe Routes To School Sidewalk Projects

	Location	Linear Feet	\$150/ Linear Foot w/ drainage	
Avondale D1	Cerny Road from Patricia Drive to Marlane Drive	2,700	\$405,000	\$202,500
Cantonment D5	Webb Street to Louis Street connecting from Muscogee Road	550	\$82,500	\$41,250
	Totals	3,250	\$487,500	\$243,750

List of Funding Resources

- Community Redevelopment Area (CRA)
 Tax Increment Financing (TIF)
- Community Development Block Grant (CDBG)
- Traffic Division Safe Routes to School Grant
- Traffic Neighborhood Enhancement Grant
- Local Option Sales Tax (LOST)

Board Direction

- Direct the LOST IV funding of \$500,000 annually totaling \$2.5 Mil over 5 years
 - Add to Existing Sidewalk Program Budget through Transportation & Traffic Ops or
 - Create a Separate Sidewalk Program Budget through CRA SN

Safe Routes to School Sidewalk Projects FY 2015

Project Name	Phase	District	Year	Project Location	Cost	
			FY2015			
ADA Bus Stop upgrades		4	2014/2015	District 4	\$ 50,000.00	Complete
Signal Light		5	2014/2015	Hwy 29 and Atmore	\$ 250,000.00	Complete
				Bellview Ave from Mers Ln to Memphis Ave; Memphis Ave from Bellview Ave to Michigan Ave; Community Dr. from Bellview Ave to		
Bellview Avenue SRTS Grant		1	2014/2015	Godwin Ln; Denver Ave from Michigan Ave to	\$ 425,000.00	Grant Funded Complete
Bobe Street		3	2014/2015	From Pace Blvd. to E Street	\$ 300,000.00	Complete
Myrtle Grove SRTS Grant		2	2014/2015	61st from Jackson Street to Fairfield Dr; Flaxman from 61st to 65th Ave; 65th North from	\$ 825,000.00	Complete
Massachusetts Avenue		3	2014/2015	From W Street to Pace Blvd.	\$ 350,000.00	Complete CRA Funded
Massachusetts Avenue		3	2014/2015	Intersection Improvements	\$ 50,000.00	Complete
					\$ 2,250,000.00	

Safe Routes to School Sidewalk Projects FY 2016

Phase	District	Year	Project Location	Cos	it	
		FY2016				
	1	2015/2016	From Sorrento Rd. to Meadson Rd.	\$ 230	,000.00	In Construction
	2	2015/2016	From Existing sidewalks to Osage Trail	\$ 200	,732.00	In Design
	3	2015/2016	from Young Street to W Scott Street	\$ 42	,000.00	In Design
	3	2015/2016	From Existing sidewalks to Buddy Lane	\$ 35	,000.00	In Design
			Montclair Road from Mass. Ave. to Havre Way;			This is a sidewalks and
			Havre Way to Medford Ave; Cranston Ave to			Safe Neighborhood
	3	2015/2016	Michigan Ave; Bristol Ave from Medford Ave to	\$ 750	,000.00	Project
	4		Ongoing Project	\$ 60	,000.00	In Construction
	5	2015/2016	From Hwy 29 to Webb	\$ 200	,000.00	In Design
				\$ 1,517	,732.00	
			Total FY2011 - FY2016	\$ 6,162	,762.00	
	Phase	1 2 3 3 3	FY2016 1 2015/2016 2 2015/2016 3 2015/2016 3 2015/2016 3 2015/2016	FY2016 1 2015/2016 From Sorrento Rd. to Meadson Rd. 2 2015/2016 From Existing sidewalks to Osage Trail 3 2015/2016 from Young Street to W Scott Street 3 2015/2016 From Existing sidewalks to Buddy Lane Montclair Road from Mass. Ave. to Havre Way; Havre Way to Medford Ave; Cranston Ave to 3 2015/2016 Michigan Ave; Bristol Ave from Medford Ave to Ongoing Project 5 2015/2016 From Hwy 29 to Webb	FY2016	FY2016 1 2015/2016 From Sorrento Rd. to Meadson Rd. \$ 230,000.00 2 2015/2016 From Existing sidewalks to Osage Trail \$ 200,732.00 3 2015/2016 from Young Street to W Scott Street \$ 42,000.00 3 2015/2016 From Existing sidewalks to Buddy Lane \$ 35,000.00 Montclair Road from Mass. Ave. to Havre Way; Havre Way to Medford Ave; Cranston Ave to 3 2015/2016 Michigan Ave; Bristol Ave from Medford Ave to \$ 750,000.00 4 Ongoing Project \$ 60,000.00 5 2015/2016 From Hwy 29 to Webb \$ 200,000.00 \$ 1,517,732.00

Total FY 2011 to 2016 - \$6,162,762.00

Safe Routes to School Sidewalk Projects FY 2017

		FY2017			
Patricia Drive	1	2016/2017	From Marlane to existing sidewalks	\$ 165,000.00	
Osage Trail	2	2016/2017	From Cherokee Trail to Tonawanda Dr.	\$ 50,000.00	
Cody Lane / Olive Road west	3	2016/2017	live Rd to Johnson Ave /From Palafox to the RXF	\$ 150,000.00	In Design
Tippin Avenue	4	2016/2017	From Parazine to Johnson Ave	\$ 165,000.00	
Webb / Bus stop	5	2016/2017	From Existing sidewalks to Louis Street	\$ 140,000.00	In Design
				\$ 670,000.00	

SRTS Sidewalk Plan Proposed FY 2017 to 2022

		Proposed 5 Year	r Side	walk Plan	1							
Project Name	District	Project Location	F	Y2018	FY2019	FY2020	FY2021	FY2022		No	otes	
Olive Rd. West (Phase I)	D4	Cody Ln. to Existing Sidewalk	\$	860,000					0.75+/-	Miles from	n Ensley Ele	ementary
PE & CST = \$860K												
Olive Rd. West (Phase II)	D3	Cody Ln. to CR95A			\$ 1,100,000				0.66+/-	- Miles from	n Ensley Ele	ementary
PE & CST = \$1.1M												
Chemstrand Rd. (South)	D3	Johnson to Nine Mile Rd.				\$ 720,000			0.73+/-	- Miles from	n Ensley Ele	ementary
PE & CST = \$720K												
Chemstrand Rd. (Central)	D5	Nine Mile to Ten Mile Rd.					\$1,500,000		0.54+/-1	Viles from I	Lipscomb E	Elementary
PE & CST = \$1.5M												
Muldoon Rd.	D1	Cerny Rd. to Saufley Field Rd.						\$ 660,000	0.52-	⊦/- Miles fro	m Bellview	Middle
PE & CST = \$660K												
61st Ave.	D2	Tonawanda to Fairfield Dr.						\$ 400,000	0.31+/- 1	Miles from S	Sherwood E	 Elementary
PE & CST = \$400K									0.27	+/- Miles fro	m Escamb	ia High
		Totals	\$	860,000	\$1,100,000	\$ 720,000	\$1,500,000	\$1,060,000				
								\$5,240,000				

SRTS Sidewalk Plan Proposed FY 2023 to 2027

		Proposed 5 Year Sidew	/alk Plan - Yea	rs 6 - 10							
Project Name	District	Project Location	FY2023	FY2024	FY2025	FY2026	FY2027		No	otes	
Muldoon Rd.	D1	Saufley Field Rd. to Bellview Ave.	\$ 420,000					0.52	0.52+/- Miles from Bellview Middle		
PE & CST = \$420K											
Tonawanda Dr.	D2	Mobile Hwy. to 61st Ave.	\$ 622,500					0.15+/-	Miles from S	Sherwood E	lementary
PE & CST = \$622.5K								0.76	+/- Miles fro	m Escambi	a High
Chemstrand Road North	D5	Ten Mile Rd. to Kingsfield Rd.		\$1,500,000				0.55+/-	Miles from l	Lipscomb El	lementary
PE & CST = \$1.5M											
W. Roberts Rd.	D5	Pine Forest Rd. to Tate Rd.			\$1,400,000			0.	56+/- Miles	from Tate H	ligh
PE & CST = \$1.4M											
W St.	D3	port Blvd. to Hwy 29. (Pensacola Bl	<u> </u> vd.)			\$ 480,000		1+/- [Mile from B	rown Barge	Middle
PE & CST = \$480K											
Jordan Street	D3	Pace Blvd. to W St.				\$ 437,500		0.62+/-	Miles from	Oakcrest Ele	ementary
PE & CST = \$437.5K								0.24	1+/- Miles fr	om Catholic	High
Johnson Ave.	D4	Davis Hwy. to Olive Rd.					\$2,400,000	0.25+/	- Miles fron	n Ferry Pass	s Middle
PE & CST = \$2.4M											
			\$ 1,042,500	\$1,500,000	\$1,400,000	\$ 917,500	\$2,400,000 \$7,260,000				

AI-12146 10.

BCC Regular Meeting Meeting Date: 05/04/2017

Issue: Committee of the Whole Recommendation

From: Pam Childers, Clerk of the Circuit Court & Comptroller

Recommendation:

Committee of the Whole Recommendation.

Recommendation: That the Board direct staff to move forward with the items in "Plan A-Citizens' Requests Past Safe Neighborhood Designations" that are not sidewalks, come back to a Board meeting to start a program through Local Option Sales Tax, setting aside \$500,000 each year and attempting to match that each year, to construct sidewalks in the neighborhoods in Plan A first, and develop a plan for spending the Safe Neighborhood funds available for projects, other than sidewalks, in Plan A, as recommended by the Committee of the Whole (C/W), at the April 25, 2017, Committee of the Whole/Economic Development Summit (C/W #5).

Attachments

20170425 CW Backup

Committee of the Whole

Meeting Date: 05/11/2017

Issue: Correctional Facility Project Update/Inmate Housing

From: Amy Lovoy, Assistant County Administrator

Information

Recommendation:

Correctional Facility Project/Inmate Housing

(Amy Lovoy - 45 min)

A. Board Discussion

B. Board Direction

Attachments

Jail Update

6.

Jail Project Update

May 11, 2017

Correctional Facility RFP

- The RFP for the Design-Build of the Jail has been released to the 3 pre-qualified firms, and responses are due back by 6/23/17.
- The Board is scheduled to hear the presentation of the firms and make a selection on 8/8/17 and 8/9/17.

Bond Financing

- The Board authorized a bond with a net amount to the project of \$87,163,447.33.
- Since the original bond presentation, the federal reserve has raised interest rates .25% twice.
- Conditions in the bond market have also changed.
- The bond resolution is scheduled to come to the Board on 5/25/17.
- Bond closing on or about 6/21/17.

Sources and Uses of Funds

SOURCES OF FUNDS*	
Bond Proceeds	
Par Amount of Bonds	\$83,055,000
Net Premium	5,825,559
TOTAL SOURCES	\$88,880,559
USES OF FUNDS*	
Project Fund Deposits	
Project Fund	\$87,163,447
Other Fund Deposits	
Capitalized Interest Fund	1,028,625
Delivery Date Expenses	
Cost of Issuance 1	335,503
Underwriter's Discount	<u>352,984</u>
TOTAL USES	\$88,880,559

Financing Schedule

	OUTST	ANDING DEBT SE	RVICE		PROPOSED D	EBT SERVICE*		TOTAL
Year Ending	Principal	Interest	Total	Principal	Interest	Capitalized Interest	Total Series 2017 Net DS	Aggregate Net Debt Service
10/1/2017	\$3,380,000	\$1,992,374	\$5,372,374	-	\$1,028,625	(\$1,028,625)	-	\$5,372,374
10/1/2018	3,480,000	1,892,842	5,372,842	495,000	3,703,050		4,198,050	9,570,892
10/1/2019	3,580,000	1,790,351	5,370,351	520,000	3,678,300		4,198,300	9,568,651
10/1/2020	3,685,000	1,687,650	5,372,650	545,000	3,652,300		4,197,300	9,569,950
10/1/2021	3,790,000	1,576,386	5,366,386	570,000	3,625,050		4,195,050	9,561,436
10/1/2022	3,905,000	1,464,760	5,369,760	600,000	3,596,550		4,196,550	9,566,310
10/1/2023	4,020,000	1,349,746	5,369,746	630,000	3,566,550		4,196,550	9,566,296
10/1/2024	4,140,000	1,233,374	5,373,374	660,000	3,535,050		4,195,050	9,568,424
10/1/2025	4,260,000	1,109,378	5,369,378	695,000	3,502,050		4,197,050	9,566,428
10/1/2026	4,385,000	983,893	5,368,893	730,000	3,467,300		4,197,300	9,566,193
10/1/2027	4,515,000	854,712	5,369,712	765,000	3,430,800		4,195,800	9,565,512
10/1/2028	4,645,000	722,966	5,367,966	805,000	3,392,550		4,197,550	9,565,516
10/1/2029	4,780,000	584,850	5,364,850	845,000	3,352,300		4,197,300	9,562,150
10/1/2030	4,925,000	444,024	5,369,024	885,000	3,310,050		4,195,050	9,564,074
10/1/2031	5,075,000	298,923	5,373,923	930,000	3,265,800		4,195,800	9,569,723
10/1/2032	5,225,000	149,801	5,374,801	970,000	3,228,600		4,198,600	9,573,401
10/1/2033				3,590,000	3,189,800		6,779,800	6,779,800
10/1/2034				3,730,000	3,046,200		6,776,200	6,776,200
10/1/2035				3,880,000	2,897,000		6,777,000	6,777,000
10/1/2036				4,035,000	2,741,800		6,776,800	6,776,800
10/1/2037				4,195,000	2,580,400		6,775,400	6,775,400
10/1/2038				4,365,000	2,412,600		6,777,600	6,777,600
10/1/2039				4,540,000	2,238,000		6,778,000	6,778,000
10/1/2040				4,720,000	2,056,400		6,776,400	6,776,400
10/1/2041				4,910,000	1,867,600		6,777,600	6,777,600
10/1/2042				5,105,000	1,671,200		6,776,200	6,776,200
10/1/2043				5,310,000	1,467,000		6,777,000	6,777,000
10/1/2044				5,575,000	1,201,500		6,776,500	6,776,500
10/1/2045				5,855,000	922,750		6,777,750	6,777,750
10/1/2046				6,145,000	630,000		6,775,000	6,775,000
10/1/2047	,			6,455,000	322,750		6,777,750	6,777,750
TOTAL	\$67,790,000	\$18,136,029	\$85,926,029	\$83,055,000	\$82,579,925	(\$1,028,625)	\$164,606,300	\$250,532,329

Housing of Inmates in Other Counties

- All inmates that were housed in Santa Rosa County have been returned to housing in Escambia County.
 - Annual savings to the County will be about \$1.5 million.
- Estimated annual costs to house inmates in Walton County are about \$5.2 million.
 - Beginning in FY18 these costs, if continued, will be paid by the County's General Fund.

Plan to House Remaining Inmates

- Double bunk phase II of the Main Jail.
- Transfer Escambia's Pathways for Change participants to Santa Rosa's Work Release Center.
 - Escambia County will contribute funding for the staffing and operations of the Pathways program for both Escambia and Santa Rosa Pathways participants.
 - For the FY18 budget Pathways for Change has requested \$175,000.
- In Escambia County co-locate Work Release participants and inmates in the Work Release Center.
- Keep the Walton County housing contract viable as a contingency for overflow.

Start-Up Costs

ltem	Cost
Double-Bunking	\$35,000
Total	\$35,000

Recurring Annual Costs

ltem	Cost
Food Services	\$258,525
Savings Related to Travel (to/from Walton)	(68,655)
Office Supplies	500
4 Additional RN Positions	\$298,880
Increased Utilities	\$150,000
Total	\$639,380

Committee of the Whole

Meeting Date: 05/11/2017

Issue: My Government Online (Accela replacement) and QLess

From: Shawn Fletcher, IT Director

Information

Recommendation:

My Government Online (Accela Replacement) and QLess presentation (Shawn Fletcher/Tim Tolbert/Horace Jones - 15 min)

A. Board Discussion

B. Board Direction

Attachments

MGO-and-QLess-presentation

7.

New software for the Central Office Complex



Jurisdiction Software Suite that includes: Permits & Licensing, Solution Center, Planning & Zoning, Public Works, Community Development, Grant & Loans, GPS, Financial and GIS Software Integration and more!









(Printed Brochures Available by Request)

Benefits

- Accela Land Management online was \$255,000 last year, and it will increase by 3% December. My Government Online is \$85,000 when the organization goes live.
- ☑My Government Online was develop by a government agency in Louisiana over 10 years, which means that they understand the needs of other government agencies like the Escambia County Board of County Commissioners.
- ☑There are no upfront costs. The billing begins when the organization goes live on the system, which takes about 6 8 months.
- My Government Online is hosted online. The affected departments have viewed a live system, and the performance is much better than they presently have with the existing system.



Zero Up-front Costs and Setup Fees

	Private Sector Software Typical Costs	MyGovernmentOnline (all modules)
Setup	\$250,000+	\$0.00
Maintenance	\$20,000+	\$0.00
Training	\$30,000+	\$0.00
Phone Support	\$90+ per Hour	\$0.00

- One low, monthly fee covers all your needs even unlimited support.
- Monthly fee based on permit volume
- Technology fee to cover software cost

^{**} Graph values vary depending on jurisdiction size

^{***} Cost estimate based on software packages of comparable features.

About Our Software

Original Project leaders are still with the project.

Software has been in use for over 10 years.

Hundreds of implementations in 6 states.

Created by Government for Government.



Award Winning Software


- 2010 International Economic Development Council Program Award
- 2015 and 2016 AWS "City on a Cloud" winners











"The response from the building community to the administration has been overwhelmingly positive. They have been very vocal to the Administration that the automatic phone notifications and digital plan review is a huge time and money saver for them as they no longer have to "babysit" their job to find out results."

Carey Chauvin

East Baton Rouge
Assistant Chief Administrative Officer/Director of

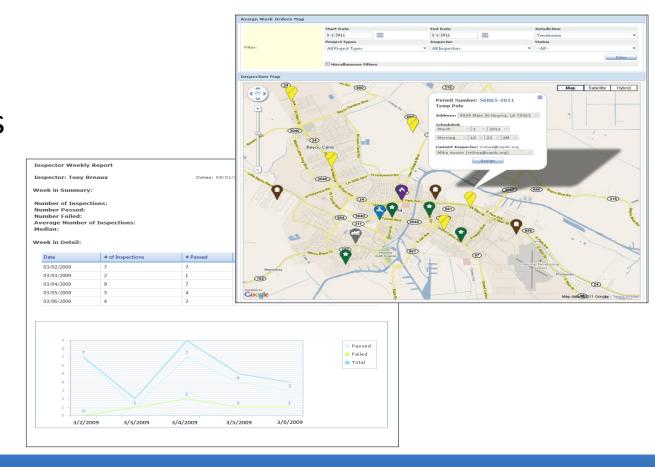
Development

225-389-3226



What are Builders and Residents Experiencing to have them Praise the System to Jurisdiction's Administrations?

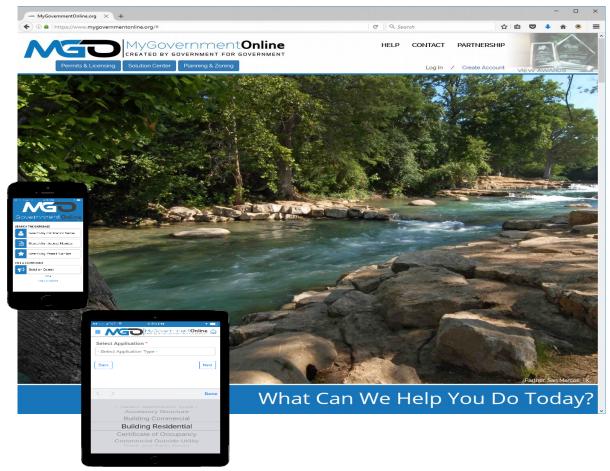
- 24 Hour Customer Portal
- Mobile Work Orders / Inspections
- Digital Plan Review
- Automatic Phone Alerts
- Automated Work Flow
- Customized Reports
- Unlimited Support





Customer Portal – Permits & Licensing

- Apply for Permits Online
- View status of "Check list" items needed to complete permit process in real time
- View Inspection Reports
- View original and revised plans
- One customer portal account allows you to manage permits, code enforcement issues, addressing and more across multiple jurisdictions!
- Historical data is stored online indefinitely
- All features are completely FREE

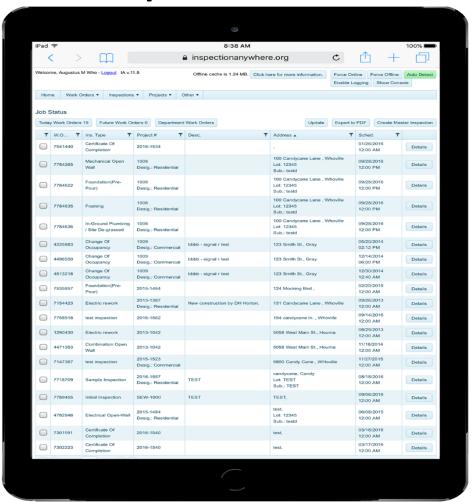


There are no charges for any of the functionality of the



Mobile Work Orders/Inspections


- Complete reports directly on the job site.
- Works without remote internet access.
- New work order alerts are sent in real time via text message and I.A. software.





Digital Plan Review

- Go green with our completely paperless plan review process to track all revisions.
- Allow multiple users and departments to review documents simultaneously.
- Drag and Drop code references and diagram schematics.






Ease of Use

"I really did not have any computers skills to speak of when I was hired and was very concerned to find out I would have to do plan review on a computer and not on paper. But after a few days I loved it and I never want to do a paper plan review again!"

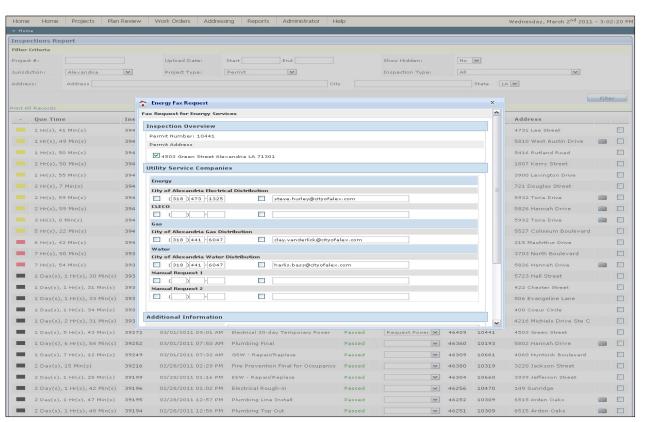
Carl Dupre
Plan Reviewer





Phone, Text and E-mail Alerts

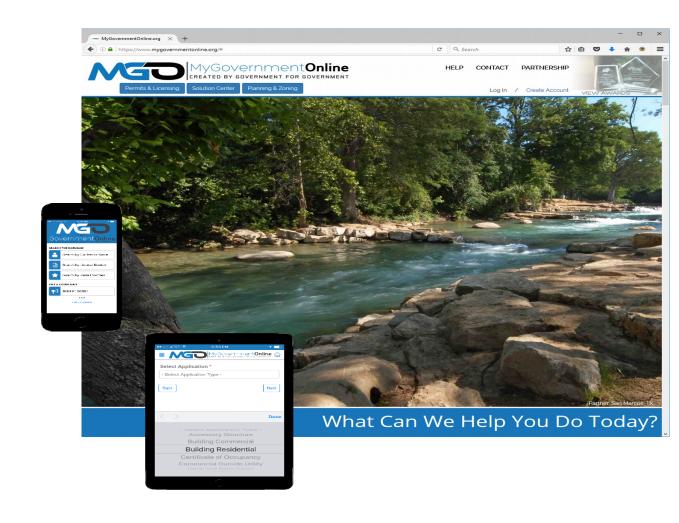
- Our system automatically calls phone
 numbers provided by the customer and reads
 their inspection results in a human voice.
- Configure automatic alerts and report delivery through e-mail, fax and text messaging.





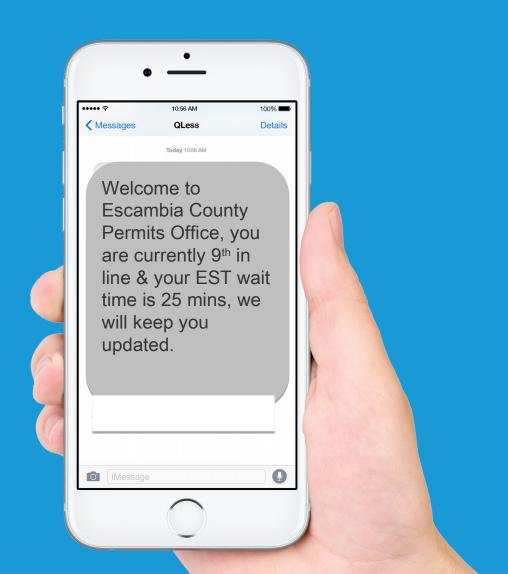
Customer Portal

- Submit Photos, Forms and Applications to a Jurisdiction from mobile or desktop devices.
- View real time work flow of a project.
- View work order results.
- View original and revised documents.
- One customer portal account allows user to manage all data across multiple jurisdictions!
- Historical data is stored online indefinitely.
- All features are completely FREE.





The Wait is Over



Benefits

- ■Better tracking of customers.
- It will provide better customer service and a better customer experience.
- Employee workload tracking
- ■Departmental continuity departments are aware of each others customers and tracking
- Employee efficiency through scheduling

Current Clients in the State of Florida



TAX/DMV clients:

Escambia County Tax (Pensacola)

Orange County Tax – (Orlando)

Bay County Tax (Panama City)

Lee County Tax – (Fort Myers)

Sarasota County Tax (Sarasota)

Okaloosa County Tax - (Niceville)

Permits/Development clients:

Broward County

Sarasota County

City of St. Petersburg

City of Orlando

QLess Components





5 Reasons Why Government Agencies Love QLess





Eliminate Long Physical Lines



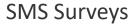
Boost Staff
Productivity and
Operational
Efficiencies



Reduced Citizen Complaints & 5 Star Yelp Reviews



Gaining Valuable
Insights with
Tracking and
Reporting

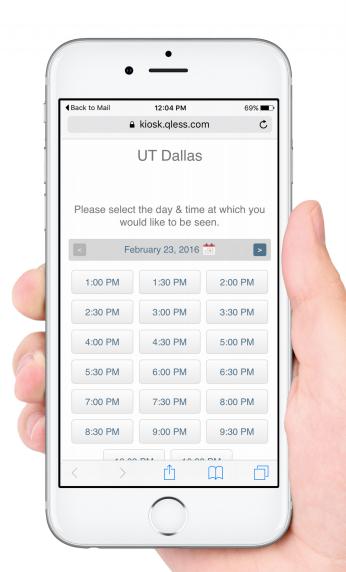




Enhance Communications and Citizen Engagement

Why QLess?





- -SaaS- Cloud Based 99.9% guarantee
- -No User Model— UNLIMITED USERS
- -Hardware Agnostic— use any hardware you want
- -Mobile Queuing (remote join)

100% Web Based -

IT cost savings, redundancy, IT time savings

No Citizen left behind - ADA

Voice-in, Kiosks, Mobile kiosks

Flex-Appointments

Collect valuable data on your appointments

Committee of the Whole

Meeting Date: 05/11/2017

Issue: Workers Compensation Program Update **From:** Amy Lovoy, Assistant County Administrator

Information

Recommendation:

Workers Compensation Program Update

(Amy Lovoy/Bob Dye - 15 min)

A. Board DiscussionB. Board Direction

Attachments

WC update

8.

Workers Compensation update

- 14.5 % total rate increased approved by NCCI effective Dec 1, 2016
 - 10.1% as a result of Castellanos v Next Door Company
 - 2.2% as a result of Westphal v City of St. Petersburg
 - 1.8% Statewide Rate increase related to updates within the Florida HCPR (Health Care Provider Reimbursement) Manual

House Bill 7085 approved

- Extends the temporary wage replacement benefits
 from 104 weeks to 260 weeks,
- Caps attorney fees at \$150 per hour
- Allows a Judge of Compensation Claims to award an hourly fee different from the statutory percentage-based attorney fee schedule

Senate Bill 1582 introduced

- Increases the time limit on temporary partial disability and temporary total disability benefits from 104 weeks to 260 weeks
- Changes workers comp attorney fees to address the Castellanos decision

<u>Impact</u>

 We could see WC rate increases up to 20% above the current14.5% increase.

- The Florida House and Senate will negotiate a final version
- Approval of final version is anticipated before July 1, 2017

Premium history and projection

• BCC

- 2014/15: \$1,144,006
- 2015/16: \$1,179,727
- 2016/17: \$1,284,463
- 2017/18: \$1,470,710 (+14.5%)
- 2018/19: \$1,764,854 (+20%)

Jail

- 2014/15: \$486,288
- 2015/16: \$1,152,316
- 2016/17: \$1,258,407
- 2017/18: \$1,440,876 (+14.5%)
- 2018/19: \$1,729,051 (+20%)

Current WC Program

- Florida Mutual Insurance Trust through the Florida League of Cities provides:
- \$25,000 deductible
- 2 Policies
 - 0869: BCC, SRIA, Clerk of the Court, Supervisor of Elections, and Property Appraiser
 - 1449: Main Jail

Options/Solutions

 Working now with our team of experts at USI to study they might help us:

- Determine the benefit of a move to a more Loss Sensitive Program
- Conduct deductible and reserve calculations through Loss forecasting
- Analyze collateral reduction opportunities
- Conduct an exposure audit

- Help implement targeted Risk Control
- Institute a Return to Work Program
- Add risk management on-line programs
- Conduct claims reviews
- Review and minimize loss adjusting Expenses

Goals

- Reduce premiums
 - Competitive marketing
 - Change in program
 - Continued emphasis on loss control
- Reduce losses
 - Carrier Loss control specialist visits to identify problem areas
 - Enhance employee safety training
 - Web based training
 - New Hire orientation
 - Safety Committee

Committee of the Whole

Meeting Date: 05/11/2017

Issue: Escambia Treating Site

From: Amy Lovoy, Assistant County Administrator

Information

Recommendation:

Escambia Treating Site (Amy Lovoy - 45 min)

A. Board Discussion

B. Board Direction

Attachments

Midtown Commerce Park

9.

Midtown Commerce Park

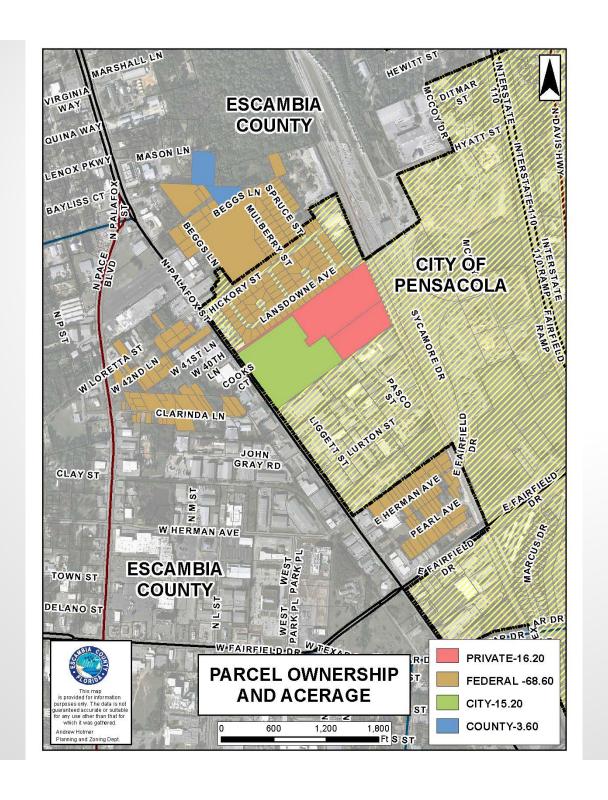
History

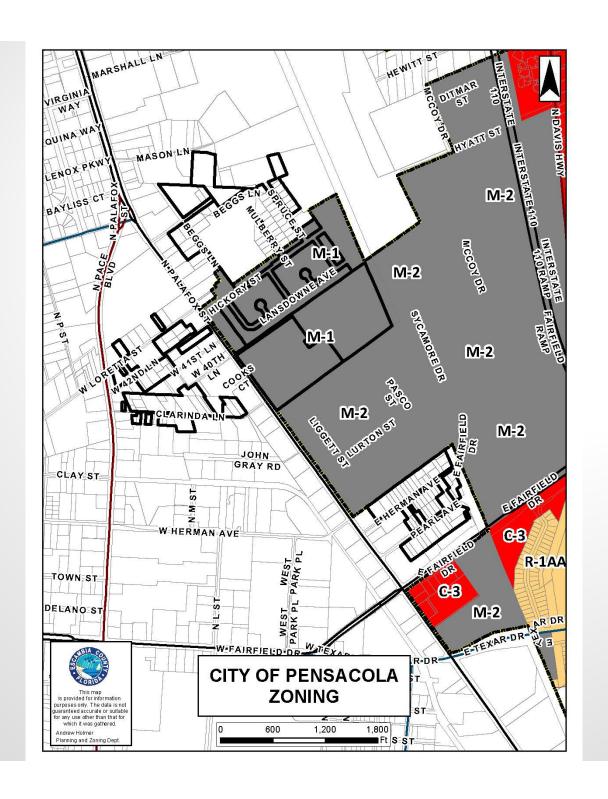
- Is a remediated superfund site located near 3910 N Palafox Street just north of Fairfield.
- The site is an abandoned wood preserving facility that operated from 1942 to 1982. The operation of this facility resulted in extensive creosote, pentachlorophenol (PCP) and dioxin contamination in the soil and groundwater.
- The Environmental Protection Agency (EPA) and the Florida Department of Environmental Protection (FDEP) conducted a remedial action that included soil cleanup and neighborhood relocation that was finally competed in 2010.

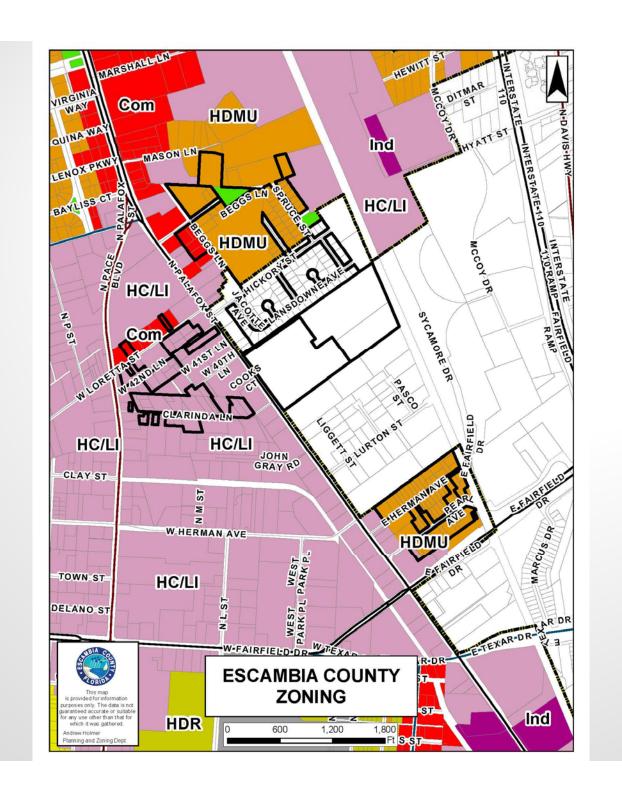
Specifications

- ▶ Total site comprises almost 99 acres.
- A 15 acre parcel is currently owned by the City of Pensacola. This parcel escheated to the County, and the Board transferred ownership of this parcel to the City several years ago.

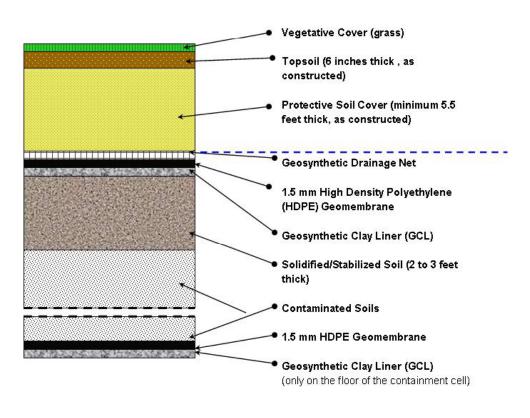








Contaminants and Structure of the Cap



Contaminants of Concern addressed as OU-1

- Polycyclic Aromatic Hydrocarbons (PAH)
- Pentachlorophenols (PCP)
- Dioxin
- Creosote

O&M Requirements

- Final Operation & Maintenance plan was adopted by U.S. EPA in March 2012. O&M activities are currently ongoing.
- The primary goal of O&M activities is to protect the containment cell and liner system during future reuse or redevelopment of the site. Protection of the containment cell and liner system will ensure the site remains protective of human health and the environment. Key elements of the O&M plan include the following:
 - o Inspections of stormwater management & subsurface drainage systems
 - Inspections of soil cover system
 - Maintenance of site vegetation (mowing)
 - Groundwater sampling & analysis
 - Leachate sampling, analysis, treatment & disposal
 - Site security & fence maintenance
 - Enforcement of institutional controls during/following redevelopment
- The owner of the property will assume responsibly for the implementation of the O&M plan and related costs under the property transfer proposal. However, the State of Florida will remain ultimately responsible for its statutory and contractual O&M obligations.
- Some aspects of the O&M plan are expected to decrease in frequency over time. Others may eventually be able to be eliminated from the plan with written consent from the U.S. EPA. O&M of institutional controls required to safeguard the on-site waste containment system will be required indefinitely.

O & M Requirements

- If FDEP and EPA change the O&M requirements without the owner's consent that results in a cost increase annually of \$50,000 or greater, FDEP agrees to share equally in the increased costs for a period of 5 years.
- If damage occurs to the liner under the cap, FDEP and the owner would equally share the costs to repair it.

O&M Estimated Costs

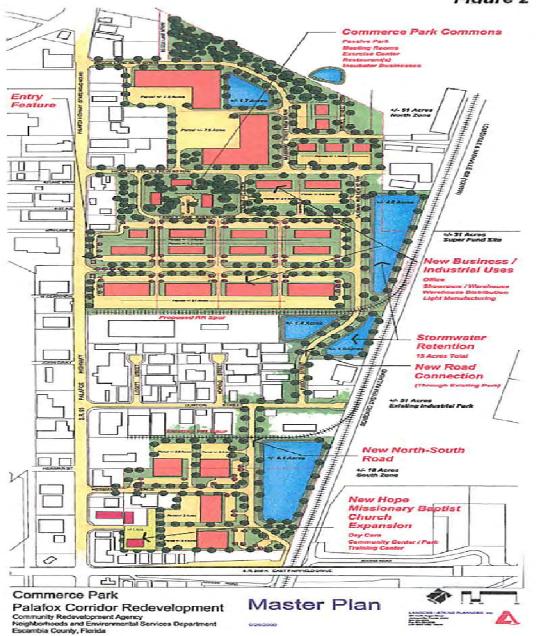
- FDEP has provided a 30-year cost estimate for O&M activities based on the current level of effort and actual costs.
- A reduction in overall O&M costs could be realized by completing certain required activities in-house, such as stormwater & drainage inspections, vegetative maintenance (mowing), security & fence maintenance, groundwater monitoring, and leachate monitoring.

O&M Category	FDEP Cost Estimate	Escambia County including Loaded Wages	Escambia County minus Loaded Wages
Maintenance	\$17,900	\$12,600	\$5,200
Inspections & Operations	\$18,800	\$9,200	\$5,100
Monitoring	\$5,900	\$3,300	\$2,300
Estimated Average Yearly Cost	\$42,600	\$25,100	\$12,600

Master Plan

- In 2000 the County contracted to have a master plan for this commerce park developed.
- Based on stakeholder input this plan focused on developing an eco-industrial park for the following targeted industries:
 - Information Technology
 - Industrial Services
 - Health & Medical Technology
 - Silicon Technology
 - Transportation Equipment

Figure 2



Economic Impact

- Based on the master plan, a economic impact study was completed in 2003.
- The findings of this study included:
 - At 100% development the park would support 1,714 jobs working in light manufacturing, wholesale trade and business service industries
 - A fully developed commerce park will generate \$32 million in federal taxes, \$10 million in state taxes and \$4.4 million in local tax revenues.

Build-Out Year	Jobs	Direct Spending
3	391	\$55,000,000
7	1,371	\$219,000,000
10	1,714	\$274,000,000

Windfall

- Should the County or City obtain ownership of the property; then sell the property, some or all proceeds from the sale of the property would be owed to the federal government to offset costs of the clean up.
- Should either the County or City retain ownership but lease the property the lease proceeds could be retained and used to pay the costs associated with maintenance and upkeep of the site.

Taxability

- Generally, County owned property is immune from taxation unless equitable ownership is conveyed in the lease.
- If a City owns the property and leases it, there is a potential that portions or all of the lease(s) would be taxable. To be exempt from taxation City owned property must be used for public purpose.

Based on the City's charter formal action of the City Council would be required to solidify the City's position; however the Mayor's recommendation to the Council on the questions posed by the County are as follows:

- Question: Would the City be willing to split ownership of the site with the County taking the parcels located west of Palafox?
- Answer: The Mayor's Office would not recommend that the City take ownership of the site or split ownership of the site.

- Question: If the County took possession of the Escambia Treating Site, would the City be willing to de-annex the portions of the site currently under the jurisdictional control of the City?
- Answer: The Mayor's Office would recommend that the City de-annex the site currently under the City's jurisdictional control with the exception of the existing commerce park consisting of Lurton St. Liggett St., Hopkins St. and Pasco St.

- Question: Would the City also agree not to annex any portions of the site after development?
- Answer: It would be easier for the Mayor's Office to recommend if there was a time limit on the agreement. The Mayor's Office would not recommend an agreement that would bind the City in perpetuity.

- Question: Will the City agree to deed back to the County the parcel located on the site (i.e. parcel number 052S301001002017)?
- Answer: The Mayor's Office would recommend that Council approve deeding the city-owned parcel on the site back to the County.

- Question: Would the City be willing to financially contribute to the development of the site?
- Answer: Absent additional details about the plan for development of the site that show a quantifiable public benefit to city residents, the Mayor's Office would not recommend the city commit to contributing financially to the development of the site.

Ownership and Jurisdiction

Jurisdiction	Ownership	City Taxes*	County Taxes*	Impact to TIF	Leases
Joint	County	No	No	None	Yes
Joint	City	Yes on Part	Yes	Positive	Yes
Joint	3 rd Party	Yes on Part	Yes	Positive	No
City	County	No	No	None	Yes
City	City	Yes	Yes	Negotiated	Yes
City	3 rd Party	Yes	Yes	Negotiated	No
County	County	No	No	None	Yes
County	City	No	Yes	Positive	Yes
County	3 rd Party	No	Yes	Yes	No

Decision Matrix

- Does the Board want to take possession of all or part the site?
 - If the Board wants to take possession of only a portion, which portion?
- Does the Board wish to use the \$190,000 allocated in the current LOST to update the Master Plan?
- Does the Board want to develop the property, sell or otherwise convey it to a 3rd party for development?
 - If to a 3rd party, to PEDC or a private 3rd party?
- Does the Board want the development to occur under two sets of jurisdictional controls or a single one (i.e. building codes, land development codes)?
 - If one set of controls, which one?

Decision Matrix

If the Board wants the County to develop the site, does the Board want to set aside an allocation in LOST IV for this development?